

Glasgow City Centre
District Regeneration Frameworks

November 2022

CLIENT



Glasgow City Council

CORE TEAM

Austin-Smith: Lord

Lead Consultant, Local Urban Design, Project Management, Community + Stakeholder Engagement



Urban Design Lead, Urban Strategy, Concept development



Urban Mobility, Transport Strategy, Active Travel Strategy

ADVISORY TEAM



Creative Community Engagement, Urban Arts and Culture Advisors



Property Market Advice

usefulprojects



Urban Sustainability

Economic Consultants



Urban Mobility and Spatial Data Analysis



Sustainable Engineering

Introduction

Vision + Framework + Action Plans = Handbooks for Change

This District Regeneration Framework (DRF) sets out a future plan to deliver transformational change in Cowcaddens. Each of the 9 Districts identified in Glasgow's City Centre Strategy will have a DRF.

The approach and purpose is twofold: central and core is improving quality of life for all Glaswegians and, secondly, promoting strategic interventions to contribute to the larger, overarching goals for the city.

This DRF is intended to be a Handbook for Change; describing future ambitions for Cowcaddens and providing a practical manual to enable partnership working and guide delivery.

The issues and ideas captured in this DRF have been developed in collaboration with communities and stakeholders, drawing upon observations, fieldwork and analysis of an extensive evidence base.

Where this DRF Handbook fits in

Each District defined in Glasgow's City Centre Strategy will have a District Regeneration Framework (DRFs). The first five have been prepared in two phases covering; Sauchiehall and Garnethill, Broomielaw, St. Enoch, Central and Blythswood Districts.

This DRF is one of four covering the North-East half of Glasgow City Centre. In combination this third and final phase consists of Cowcaddens, Townhead, Learning Quarter and Merchant City.

Each DRF should be read in conjunction with the accompanying (Y)our NE Districts: Combined Regeneration Handbook, and supported by the (Y)our Engagement Report.

The ideas and projects proposed in all DRFs should be considered a 'Shared Action Plan' for all stakeholders with an interest in or responsibility for each District. This is in line with the Scottish Government's 'Place Principle' which, "all those responsible for providing services and looking after assets in a place need to work and plan together, and with local communities, to improve the lives of people taking a collaborative, place-based approach." The DRFs have been prepared in line with the Place Principle and project delivery should continue to embed this approach.



INTERNAL STUDY DOCUMENTS BASELINE RESEARCH (Y)OUR CITY > EVIDENCE + OBSERVATIONS (Y)OUR » EMERGING ISSUES CENTRE CENTRE City Centre BASELINE BASELINE TECHNICAL APPENDICES » LISTENING + LEARNING » INITIAL STAKEHOLDER **ENGAGEMENT PUBLIC DOCUMENTS** » GUIDING PRINCIPLES (Y)our (Y)OUR » FUTURE VISION FOR NE CITY CENTRE Combined » STRATEGIC THEMES AND Regeneration **PROJECTS** Handbook » COMMUNITY North-East District **ENGAGEMENT** egeneration » STAKEHOLDER Handbook TECHNICAL **ENGAGEMENT** APPENDIX ONLINE ENGAGEMENT (Y)our Learning

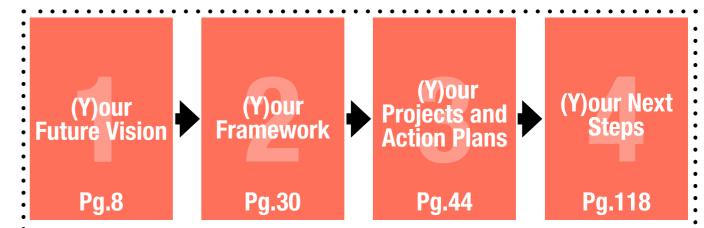
(Y)our user guide

(Y)our City Centre > (Y)our Cowcaddens

"People Make Glasgow", and the people of Glasgow have contributed to the ideas captured in this DRF Handbook. Continuing to work in collaboration will be fundamental to successfully deliver the vision, projects and objectives outlined in this DRF Handbook.

The DRF project team were appointed in March 2020. Work has progressed during the Covid pandemic and the subsequent lockdown. Fieldwork, online research and many virtual meetings have occurred to gather the evidence base, canvass opinions and co-design ideas.

The DRF team are indebted to everyone who has participated in the project; generously sharing time, energy, evidence, ideas, inspiration, hopes, dreams, commitment, practical guidance and solutions to do what needs to be done in Glasgow city centre. So, this DRF has a people-focus and is about the future of Your City Centre and Our City Centre; working together, collectively, we can transform (Y)our Cowcaddens.



How to use this DRF Handbook

This DRF Handbook is a reference guide for anyone with an interest in the future regeneration of Cowcaddens in Glasgow City Centre.

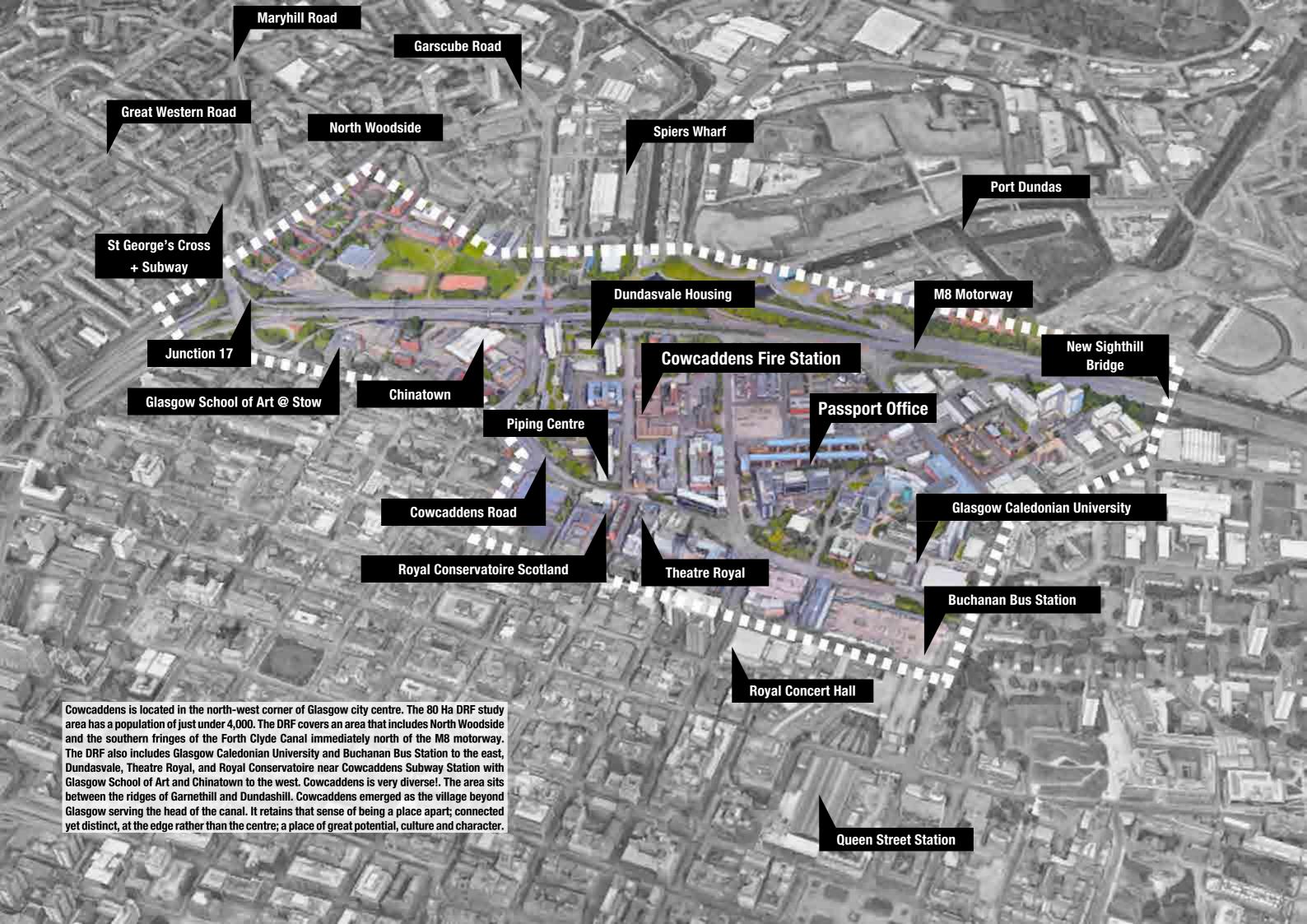
The DRF outlines a future <u>Vision</u> for Cowcaddens; setting ambitions and objectives for the place. The Vision is elaborated in a <u>Framework</u>, indicating what goes where, and why. The Framework is supported by a pack of Project Cards in an <u>Action Plan</u> indicating who needs to work with who and how to progress the ideas in to action. DRF Action Plan and Project Cards are prioritised in a DRF <u>Scorecard</u> and <u>Quick Wins</u> outlined in the **Next Steps** section.

It is considered that each of the four DRFs (Cowcaddens, Townhead, Learning Quarter and Merchant City) will be regarded as a material consideration in planning matters subject to it being consistent with the City Development Plan (CDP) and City Centre, North and Inner East Strategic Development Frameworks.

The DRFs are consistent with, and support, the CDP Strategic Objectives of:

- A vibrant place with a growing economy
- A thriving and sustainable place to live and work
- A connected place to move around and do business in
- A green place

Merchant City



(Y)our Future Vision

What are the future place ambitions? What are the objectives for Cowcaddens? What needs to change?

Cowcaddens has the potential to develop as a district with a distinct identity and a strong role to contribute to the local economy and the re-population of the city centre. Cowcaddens has space for change, and the talent, ingenuity and creativity locally to make it happen. Cowcaddens' existing communities, under-occupied buildings and land, its array of cultural and educational institutions and the presence of the M8 motorway provide clues for its future.

Cowcaddens accommodates a collection of unique assets, though these are fairly undefined in terms of their collective presence and coherence. By transforming Cowcaddens Cross a (currently missing) focal point can be developed as the heart of the community; a logical meeting point and gateway for the District. Cowcaddens Road will transform into a new District 'high street' with a strong street economy and sense of identity. By strengthening and adding to the collection of cultural and leisure amenities, truly unique and diverse places can be created and celebrated. Creating attractive covered routes and convivial gathering places beneath the M8 will connect communities north and south. In combination these interventions will bring the City Centre northwards, transforming Cowcaddens into a gateway to central Glasgow.

Cowcaddens' strengthened positioning as a productive and creative district offering new ways to work and live forms the basis for the programmatic and spatial Framework for its future development. This is explained in Chapter 2, and the Projects and Actions to deliver are outlined in Chapter 3.

Future North-East City Centre

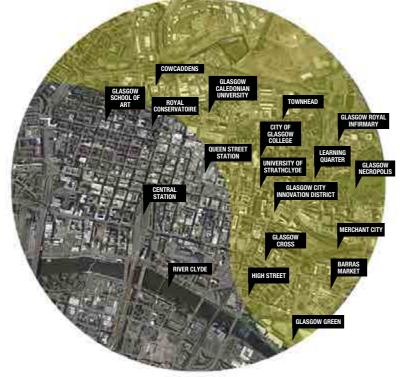
The NE Districts present an opportunity to redefine Glasgow's City Centre for the rest of the 21st Century; a fresh, diverse and dynamic place which complements the rest of the City and the best of what's there already. Now is the time for an holistic approach to enhance the whole of Glasgow, and its City Centre. Starting here.

Here is an opportunity to transform the everyday city and quality of life for all in these Districts. **The NE Districts become the key to unlock, and link up, complementary action in rest of the City Centre and across communities across the city-region.** This is, therefore, a project of local, regional and national importance. Glasgow city centre feels and functions as two distinct parts; the core and dense South-West grid and the more fragmented North-East.

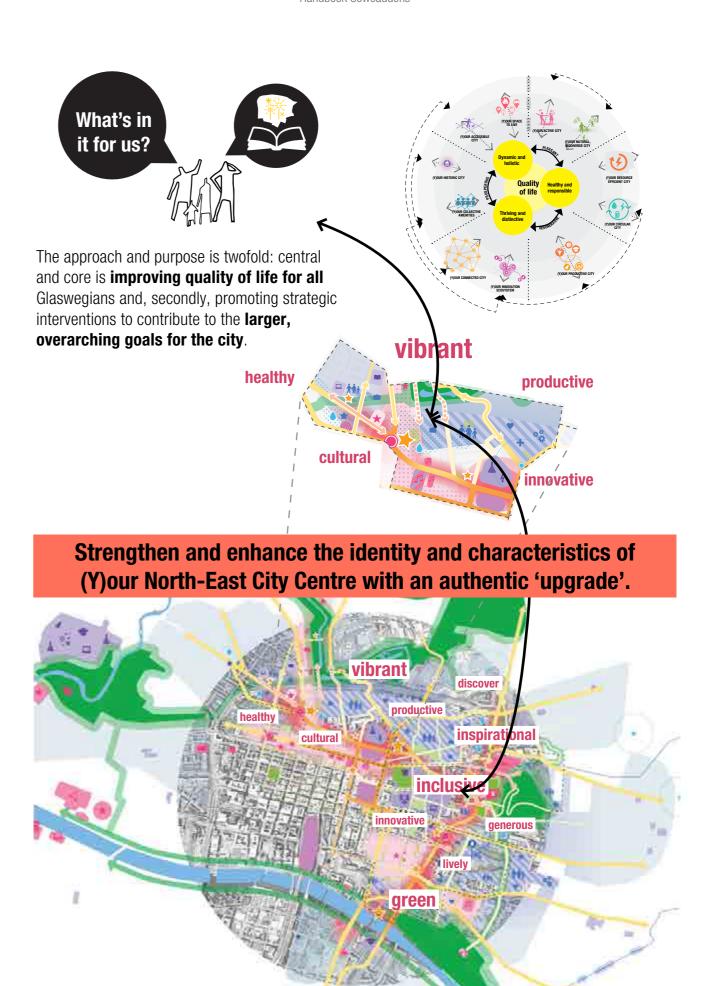
The Yin Yang diagram implies that the north-eastern Districts will complement rather than copy what already goes on elsewhere in the City Centre. **Both halves of the city can come together to become more than the sum of their parts – achieving synergies by thinking and planning holistically.**

Within this wider concept, Cowcaddens especially offers some 'breathing space' for a healthier, thriving and caring City Centre that is a great place to live, be creative and contribute. An 'upgrade' on multiple levels is proposed to enable this part of the city to truly fulfill this potential. Cowcaddens' industrial past and the available space translate to a place that cultivates urban creativity, production and innovation driven by its diverse communities and world-class arts, culture and research institutions. Combined with a range of new homes and quality green, public spaces, Cowcaddens can provide an exciting and one-of-a-kind living, working and creative environment for Glasgow.

Making the shift from a disjointed to a high performing, complementary City Centre that is diverse, dynamic and inclusive.







(Y)our Future Cowcaddens

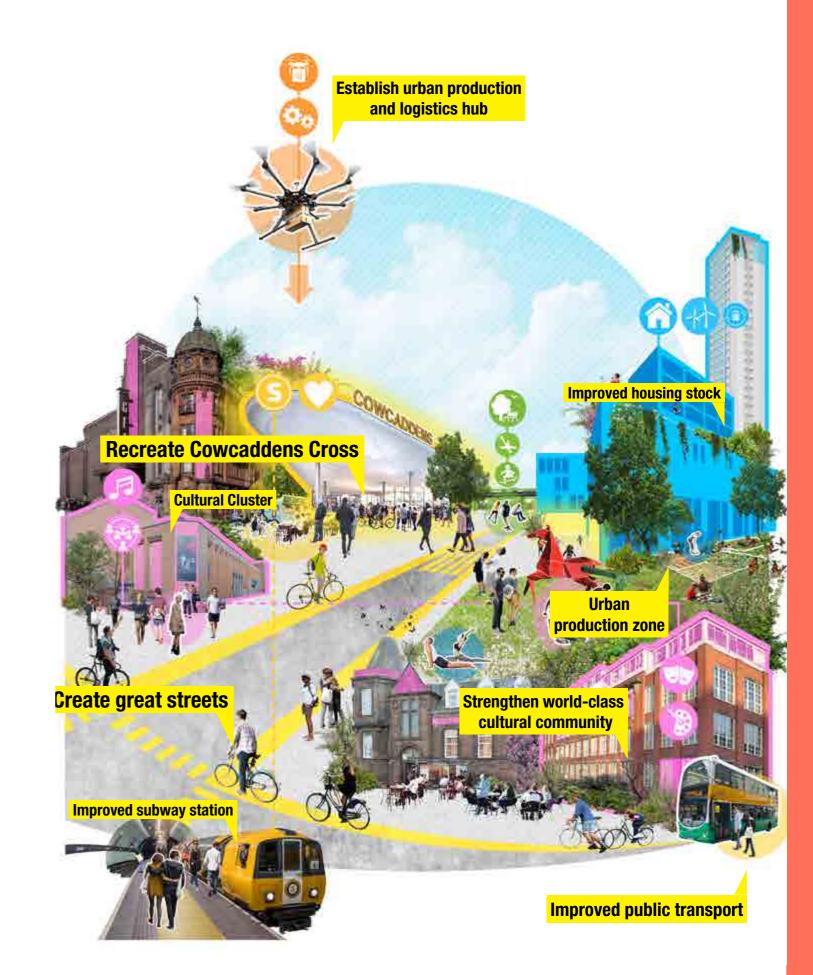
In Cowcaddens, the industrial past of the city is revived and reinvented.

A dedicated production zone along the M8 makes use of its good accessibility and provides space for bold entrepreneurs to experiment, to make a bit of noise, and to do things a little (or very) differently – be it new industry or practicing **varying forms of craftmanship in an urban setting.** It is strongly tied to local expertise, fostering a sense of the collective creativity of the City and enhancing local, circular economy supply chains.

The presence and vicinity of renowned higher education institutions and a vibrant cultural area invites collaboration and innovation. **These are firmly anchored in the urban fabric**, interacting with the city and inviting communities to make use of their facilities, open spaces and to access opportunities for new skills, opportunities and training. The available space in the District is a strong asset here — not just for developing an area for urban production, but also in nourishing the city centre nightlife and in providing a stage for tryouts and public events, **activating public space and engaging the Cowcaddens community.**

At the same time, the District is developing into a complete and compact neighbourhood. Previously somewhat neglected and dominated by infrastructure and monofunctionality, it now offers a pleasant living environment with **substantial upgrades to existing housing alongside new housing that meets more diverse needs, provides quality services and amenities, green and public space, and public transport options within a 20-minute walk, or much less. This includes mixed-use developments, exploring new ways of living and working, new public facilities to bring the community together, and a network of greenspaces with an upgraded canal-front and plenty of room for (urban) sports. As a result, Cowcaddens will become an attractive place to live for folk of all ages and stages in life.**

Improved connections and a more walkable, attractive neighbourhood will increase accessibility, while the negative impacts of the M8 will be transformed — by establishing connections and cleverly activating the spaces under and along the motorway, the M8 will be integrated in the surrounding Districts. It turns from a backside into a frontside, becoming a gateway connecting the City Centre and the communities north of the M8. Cowcaddens' distinct identity and spirit endures. It points to an emerging and dynamic 21st Century City District characterised by its creativity, productivity and culture.



What is needed

for (Y)our

Cowcaddens

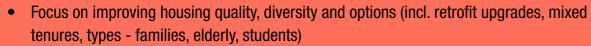
Main issues

Issues that require attention and action

The NE Districts of Glasgow City Centre present an opportunity to transform the city to anticipate the big issues of our era:

- Addressing the climate emergency;
- · Social, health, economic and environmental inequalities, and
- Enhancing quality of life as we recover from the Covid pandemic.

Getting it right in these NE Districts will enhance the whole City Centre, link regeneration effort between the City Centre and the communities across the city-region.



- Create walkable 20-min neighbourhood (easy access to local services, amenities, opportunities)
- Improve quality of living at local level (e.g. High Street economy)
- Support diverse economic development with focus on local production, logistics and cultural / creative economy.
- Celebrate diverse local identities and heritage (e.g. Chinatown)
- Foster creative networks and culture assets as a driver for change (arts, creativity, learning)
- Give the District a focal point: where is the heart of Cowcaddens?
- Cowcaddens as a Gateway in to the City Centre
- Upgrade key connections to/from surrounding north and West End communities
- Dissolve barriers and restore connections (under M8)
- Open up campuses and interconnections with and between communities
- Improve street and active travel network, reducing impact of car
- Restore connections to Canal District : extend structured blue-green networks
- Join up / max. benefit of planned investment (e.g. Underline, Connecting Woodside)
- Adapt / retrofit / future-proof existing buildings and heritage assets
- Upgrade District sustainability performance.

For some of these issues and ambitions, joint development with other areas and Districts is required:

- Cowcaddens will be leading in the development of the new production hub of the North-East, but
 Townhead will play a role in this as well. The north of Townhead is part of the new production zone, with
 both Districts having a strong connection with the Learning Quarter.
- The further establishment of cultural/nightlife in the District should go hand in hand with developments and organisation in Sauchiehall, and to a lesser extent Central.
- Integrated and efficient mobility and connectivity are linked to an embedded local network, with implications for the wider north-east city centre and peripheral areas (connections to hills and nature).

14


Ambitions

Place-specific goals

Provide quality + diverse housing options



2 Create compact, mixed-use 20min District



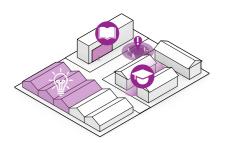
3 Vibrant, healthy streets + spaces



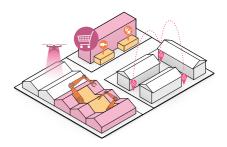
4 M8 : from barrier to connector and gateway



5 Strong alliances between institutions + sectors



6 Developing an urban productive zone and facilitating last mile logistics platforms



Interconnected District communities + culture



8 Integrated and efficient mobility networks



Core values

What does the future Cowcaddens stand for?

Building on the District's existing and potential qualities, there are several main characteristics that will inform and guide future actions and development. These core values can be used as a tool to determine what interventions are needed and whether proposed developments or transformations of the urban fabric fit the District's character as a productive, creative and providing environment.

PRODUCTIVE

The vacant and derelict land, availability of empty or under-occupied buildings, concentration of knowledge and cultural institutions and the M8 running through its urban fabric, make the district the ideal location for a production zone 2.0 – suitable for intense and smaller scale, clean, advanced manufacturing. light production, workshops, makerspaces and creative industry, as well as distribution and last mile logistics.

CREATIVE

The presence of several established cultural and arts institutions (including GSA), the creative industries and nightlife in and around the district, in combination with the available space, facilitates and fosters a creative culture of cross-overs and collective inventiveness – not only when it comes to the local creative, knowledge and leisure economies, but also for exploring new ways of living, working and collaborating in an integral way.

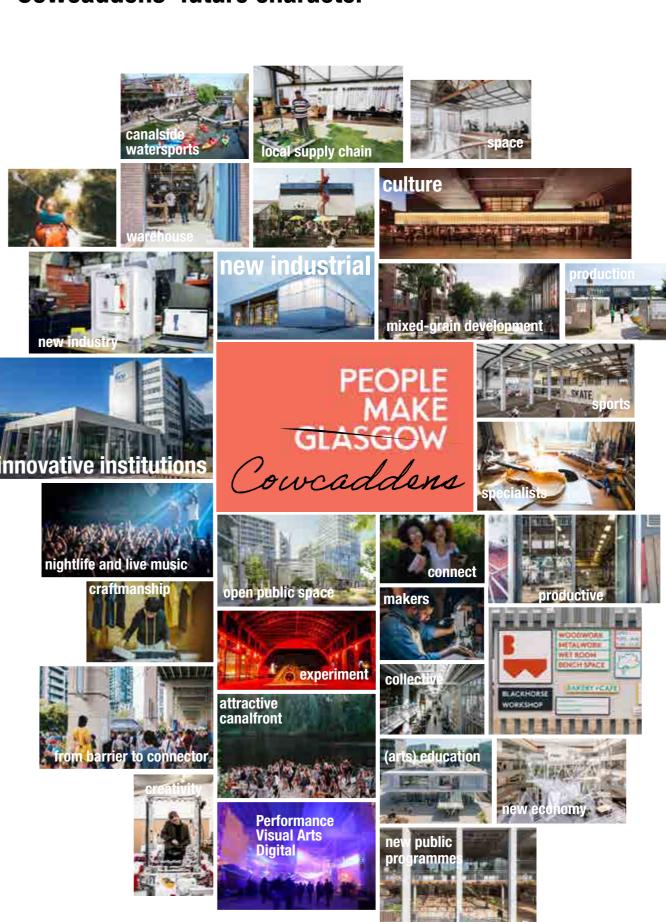
PROVIDING

The district develops into a 20-minute neighbourhood, providing residents with everything they need within walking distance: food, services, good housing, natural environments and public programmes facilitated by local anchors. On the city level, its good accessibility enables the development of an 'urban service hub' with a convenient set of services as a one-stop shop for Glaswegians and visitors alike.

- Refurbished and new workshops / warehouses
- Studios, makerspaces and workshops
- Circular economy, remanufacturing hubs
- Production zone anchored in the city with an open character and public activities
- Strategic production, operational and logistics locations, close to M8
- Strong anchoring of arts and culture institutions in the district, both spatial and programmatic
- Crossovers between (creative) production and education
- Innovative housing options, combining living and working
- M8 underpasses as community assets
- Institutions programming public space

- Complete package of quality amenities within walking distance
- Stimulating public outreach, workshops/courses and activities.
- Urban service hub, easily accessible by car and public transport, for comfortable weekend shopping
- Logistics hub servicing the city

Cowcaddens' future character



Cowcaddens currently

Setting the scene

Promote a greater mix of uses at neighbourhood level and ensure the provision of supporting 'amenity' uses (including high quality public space) within business-focused locations like the Cowcaddens/Dobbies Loan/Hanover Street area.

City Centre SDF (2021)





University for the Common Good

Glasgow Caledonian

GSA, Strathclyde and **Caledonian Universities:** promote campus development with supporting uses to activate adjacent streets.

City Centre SDF (2021)

"There is a total lack of green space in this area and the green space that exists is not pleasant. In particular, the M8 going straight through this part of the city is a real shame. ... It would also be helped by actions to increase and encourage cycling / public transport within the city to encourage people to leave their cars at home.

The Cowcaddens area has a strong social housing

community within the recently refurbished

Dundasvale Court flats. These flats account for the majority of residential properties in this area,

with the bulk of the remaining land held by the Caledonian University and the bus station. Glasgow City Centre Living Strategy (2015)







Neighbourhoods that suffer ongoing disruption or severance from the city centre due to proximity to the M8, traffic dominated streets or the presence of vacant land and derelict land, present an opportunity for urban repair and renewal (such as Cowcaddens

City Centre SDF (2021)

and Port Dundas).



District Regeneration Frameworks 06-09 Handbook Cowcaddens



"It's time to embrace the change and recognise that Glasgow has a canalside in the city centre, which should be celebrated."

via Commonplace website

Cowcaddens and Townhead have a number of small but longestablished residential communities, highly dependent on social housing, where the population is significantly older than city centre average, with less well-qualified residents who are more likely to work in routine or elementary occupations.

(Y)our City Centre Vision Baseline Report (2018)

Cowcaddens as a Peripheral Densification Area, where development should seek to restore cohesion and definition to the built form of these fragmented areas and introduce a density of people and civic uses to create vibrant and liveable urban neighbourhoods that seamlessly connect the city centre with its surrounds.

City Centre SDF (2021)

"An almost total lack of any urban coherence in this particular area. Large areas of surface car parking, buildings which shrink away from the streets, no passive surveillance and mono-use. Streets feel unsafe after dark."

via Commonplace website











Strengthen creative community at Speirs Locks and stimulate leisure economy in Cowcaddens, including dining and nighttime economy.

City Centre SDF (2021)

District Regeneration Frameworks 06-09 Handbook Cowcaddens

Cowcaddens engagement

What we were told

Open space

- Hostile pedestrian environments caused by vehicle domination + noise / air pollution from M8
- Safety issues associated with M8 and underpasses a deterrent for people walking in Cowcaddens
- Total lack of green space
- Spaces for people to gather limited Cowcaddens lacks a centre / focal point
- Canal area under-utilised
- Maintenance of open spaces poor

Getting around (movement and connectivity)

- Severance caused by the M8 + associated flyovers
- Serious lack of sufficient cycle + pedestrian infrastructure
- Vehicle dominated
- Wayfinding very poor + unclear
- Cowcaddens seen as a connecting District not a destination place
- General maintenance lacking Cowcaddens feels unloved + neglected
- On-street Parking problematic

Buildings

- Significant cluster of arts + culture downplayed; Great potential of Renfrew Street 'Avenue of the Arts', GSA Stow College campus + Canal campus
- Key Institutions (RCS, GCU, GSA at Stow College + Buchanan Bus Station) are uninviting and their associated public realm does not feel welcoming to the public- frontages + green spaces lacking
- Area around Gushet Building to Cowcaddens Subway seen as a potential focal point for the District
- Glasgow School of Art Stow Campus car park underutilised - could be an open space for pop-up exhibits
- Dundasvale flats could be more visually appealing

Community and social (activity)

- Cowcaddens has a diverse population that must be given a voice + celebrated eg. cultural assets such as Chinatown should be more visible + celebrated
- Cowcaddens needs more permanent residents
- Relationship between Communiy and Higher Eduction Institutions (Universities etc.) needs to be strengthened

Ideas suggested

- Occupying the underside of the M8 with activity + improved pedestrian / cycle infrastructure would greatly improve connections to West End into City Centre; Glasgow's largest continuous covered space; creatively populate the underside of the M8 Viaduct
- Green buffer / Noise buffer to M8 a possible improvement solution
- Clearing existing vegetation a potential quick win; existing overgrown vegetation creating enclosured, unsafe spaces that facilitate anti-social behaviour
- Better public spaces quality green spaces with clear, connected pathways; more trees, green areas + parklets, spaces to sit, eat + relax
- Improved street layouts which prioritise pedestrians / cyclists - wider pavements + introduction of cycle lanes
- West Graham Street / Garscube Road / Cowcaddens Road Junction by Cowcaddens Underground Station a real opportunity to create a district core as key thoroughfare with a pedestrian / active travel focus
- Multiple crossing points required on Cowcaddens Road to lessen vehicle dominanace + improve safety
- Improved wayfinding, signposting and safety Canal Quarter could be a significant destination if connections north and wayfinding are improved
- Celebrate diversity as part of identity Chinatown a significant cultural asset with great potential to enhance
- Potential for an Arts Strategy that celebrates the rich variety of creative/ cultural institutions
- Potential of Avenue of the Arts to Renfrew Street huge;
 vast array of cultural institutions must be more visible
- Potential to introduce more cafés and bars around the Canal and Cowcaddens Road onto Renfrew Street
- Strengthened sense of community an established and active community council for Dundasvale
- Better Community / Higher Education collaboration
- Connecting Woodside / Glasgow Avenues projects identified as key catalysts for current and future development of Cowcaddens
- Opportunity for Mixed Use, Logistics, Innovation to North Cowcaddens
- More housing in the District -opportunity to test innovative housing solutions
- Strong live/work housing potential for retaining graduates of major Higher Education Institutions
- ²⁰ Resident-only parking



"Cowcaddens Road is a barren, segregated 1970s car centric road that is unpleasant to walk near. It should be turned into a softer boulevard connecting with Garscube Road."

"The public area outside the Conservatoire should be an asset to the city. Currently it is poorly designed and poorly maintained. The space should be remodelled. Removing the little-used bridge at the Savoy Centre should be the first task. Improve the paving, move the bike racks away from the corner of Hope Street / Renfrew Street - a performance space outside the Conservatoire would be great."

"Glasgow's Chinatown is an absolute joke, especially compared to others within the UK. It's a big project, but some kind of plan for either relocation of the gates to a less forbidding area, or completely reclaiming and developing this area with a vibrant Chinatown in mind has to be undertaken at some point."

The motorway scars the city and divides its people. The noise, pollution and frenetic pace of movement makes the city feel like an uncomfortable space and undoubtedly leads to less footfall coming from the West inwards.

"Cowcaddens Road could do with some planters / bushes / trees planted in the traffic island that runs a fair length of Cowcaddens Road. Hoping that this will be done as part of the Avenues project.

The same could surely be done to the fence that runs round the outside of the Cambridge Street Car Park - some plants / bushes, etc would perhaps stop it looking like a Swedish prison."

"There is a total lack of green space in this area and the green space that exists is not pleasant. In particular, the M8 going straight through this part of the city is a real shame, but the pollution/noise could be combatted through increasing green spaces around here. It would also be helped by actions to increase and encourage cycling / public transport within the city to encourage people to leave their cars at home. The streets in this area, particularly around the underpass also do not feel safe to walk around at night and more could be done to address this."

"The M8 severs Port Dundas from Cowcaddens. It is possible to construct a short tunnel under the M8 at canal street to link up with the new canals side and Sighthill development."

"The bus station is an ugly and underdeveloped site with an almost completely non-active perimeter. Feels unsafe inside the perimeter as well as outside it."

"GCU campus is an island set apart from the rest of the city - it is insular, segregated and has a largely non-active perimeter with buildings that have blank façades to the adjacent main streets. Their campus masterplan and recent campus additions have completely failed to address these issues."

"There's very little access to nature and green space and it's extremely hard to cross the M8 up towards the Great Western Road. I'd love to cycle to work but there's no safe cycling route into the city. We need better routes in and out of the city that don't involve cars."

Cowcaddens engagement

Whom we spoke to

Stakeholders Consulted

This District Regeneration Framework has been prepared in collaboration with a wide array of stakeholders and consultees. Ideas and opinions have been shared by local community members, from those who live and work in the city, to major stakeholders in the four North East Districts. Regrettably, due to the Covid Pandemic, engagement and consultation has been restricted to an online setting. However the DRF team have still been able to facilitate a series of design workshops and meetings online and engage via social media. This includes two district specific community based workshops days in Cowcaddens.

The engagement process for the NE DRFs spanned a full calendar year from June 2020 - June 2021 where the DRF team facilitated countless meetings and workshops with the following:

- Local Community
- Community Councils
- Development Trusts
- Glasgow City Council departments
- Scottish Government
- National Agencies (Royal Scottish Academy of Art and Architecture, Scottish Enterprise, Scottish Futures Trust, Architecture and Design Scotland, Scottish National Heritage, Historic Environment Scotland, Scottish Environment Protection Agency)
- Further Education / Higher Education Institutions (Glasgow School of Art, Glasgow Caledonian University, Royal Conservatoire of Scotland, Glasgow City College, University of Strathclyde)
- Other Large Institutions (National Health Service, Queens Cross Housing Association, Glasgow Housing Association)
- Sectors (Creative Industries, Artists, Innovation District, Businesses, Chamber)
- Glasgow Disability Alliance, Glasgow Urban Design Panel, St Mungo's Secondary School
- Transport Organisations (Strathclyde Partnership for Transport, Network Rail, Sustrans etc.)

Cowcaddens Engagement in Numbers

1302 Social Media Followers

63 Cowcaddens Community Workshop Attendees

7 Survey Responses (414 Workshop Attendees Total)

58 Stakeholder Workshop Sessions (10 Cowcaddens Specific)

113 Cowcaddens Commonplace Tags

Over 80% of comments relating to Cowcaddens on Commonplace are negative

8 (Y)our Place Map 1 to 1 Interviews conducted in Cowcaddens

926 Stakeholder Database

"Pedestrians are an afterthought - road layouts are designed to suit cars"

- Comment from Cowcaddens Proposals Workshop

"For the communities of Cowcaddens and Townhead, with the canal as such a benefit close by, there are some real opportunities and really important to communities, as places for people to go, to walk and enjoy and get the benefits for mental health that can be found in the green/blue space"

- Comment from (Y)our Place Map 1 to 1 Interview

"There's so much potential here... the undersell of these assets certainly feels immense... culturally it's got alot going on, and it's incredibly central"

- Comment from Cowcaddens Proposals Workshop

"(Cowcaddens has been) completely disrupted by the motorway, leaving these buildings and crazy hanging spaces"

- Comment from (Y)our Place Map 1 to 1 Interview

"The 12 lane motorway a real issue to people's health and their welfare"

- Comment from Cowcaddens Ideas Workshop (Afternoon Session)

"Chinatown could be a great destination"

- Comment from Cowcaddens Proposals Workshop

Cowcaddens engagement

How we were told

The DRF team have used a 'multi-channel' engagement strategy to reach as many people as possible with an interest or stake in Glasgow City Centre.

In light of the Covid pandemic, all engagement has had to be virtual and remote, rather than via on-street and in person activities. An online presence has been more important than ever to promote the project.



Commonplace

Beginning in June 2020 the team set up the Your City Centre 2020 Commonplace website, an interactive platform inviting anyone to pin comments and ideas about each of the Districts (and specific locations in them). The tags and questions are derived from the Scottish Government 'Place Standard'.

The Commonplace survey was launched on 18th June 2020, users were asked to share their ideas to help the recovery and renewal of the four districts. In total 692 comments and 3731 agreements were submitted by 786 respondents, totalling 4423 contributions. The site has been viewed uniquely by 5297 visitors. The platform had 230 news subscribers which have opted in to be kept up to date with ongoing project news. Cowcaddens is well commented on with over 100 tags out of a total of 657. Over 75% of comments relating to Cowcaddens were negative.

The (Y)our Place Map

The (Y)our Place Map, a companion website to Commonplace, was launched in November 2020. The (Y)our Place Map complements findings on Commonplace with a deeper dive into the local communities of the 4 North East Districts, seeking to provide a platform to the voices of the marginalised and the under-represented, along with those for whom the digital platform of Commonplace is not an inviting or an available interface.

Thematic stakeholder workshops

Throughout this period the team engaged in a number of key stakeholder workshops. Originally, workshops were organised around seven themes; Knowledge Innovation + Creative Economy, Transport + Mobility, Sustainable Urbanism, Urban Infrastructure, Health and Wellbeing, Tourism, Leisure + Retail and City Centre Communities. These initial workshops invited stakeholders from key agencies to engage in the DRF process, providing the opportunity to assist in developing future plans for Glasgow City Centre. These DRF briefing and exploratory workshops encouraged stakeholders to share their expertise and local knowledge. In addition to assisting the DRF process, the workshops facilitated bridging new connections between key agencies.

A key stakeholder database was developed and is maintained in accordance with GDPR as a live document through the DRF process.

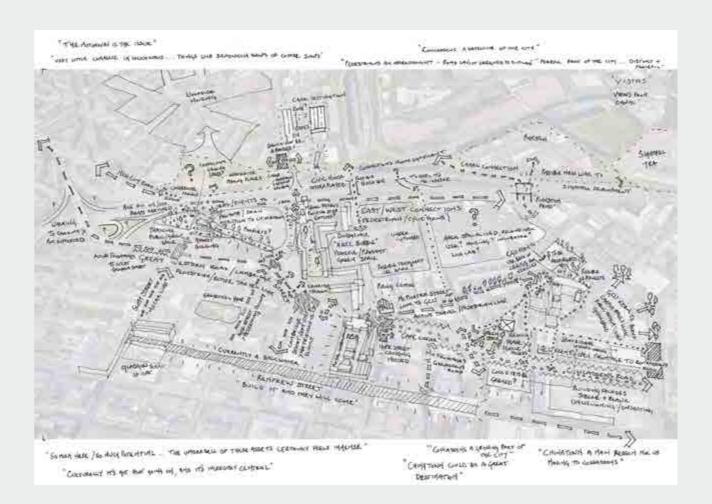
Following initial stakeholder engagement a series of community workshops ran from December 2021 - February 2021 and March - April 2021. These district specific workshops sought to gain local insight into each of the North East District communities, providing a platform for local communities to share their ideas and voice their issues. Initial consultation was carried out with afternoon and evening sessions in each District (Dec 2020- Feb 2021) with follow-up day-long workshops (March - April 2021)

Work presented at the final workshops were uploaded to the City Centre Strategy website, where interested parties could engage with the material and leave survey feedback on a series of project cards which identified possible projects in the District.

Public presentations

Throughout the engagement process the DRF team facilitated a number of public presentations to key city agencies and national bodies as well as presenting to community councils.

To seek to avoid digital exclusion a Freephone line was arranged to enable telephone surveys, whilst a (Y)our City Centre email address was set up where feedback could be emailed.



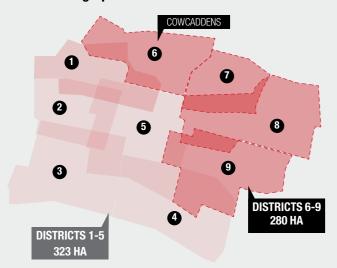


Cowcaddens Community Workshops noted issues pertaining to severance caused by the M8, parking, a lack of active travel infrastructure and community facilities as well as opportunities for improved greening, arts + culture hubs, public realm improvements and occupying the M8 for activities



Cowcaddens – Factsheet

Area + Demographics



DRF	Total (ha)
Cowcaddens (6)	80
Townhead (7)	52
Learning Quarter (8)	98
Merchant City (9)	77
NE Districts (6-9) Total (including overlaps)	307
NE Districts (6-9) Total (excluding overlaps)	280

	Children	Working Age	Pensionable Age	Total	Change in 5 yrs
Cowcaddens	434 (11%)	2,973 (76%)	509 (13%)	3,916 (100%)	+ 10.3%
Townhead	189	3,580	251	4,020	+ 15.5%
Learning Quarter	416	4,857	495	5,768	+ 15.1%
Merchant City	260	6,457	304	7,021	+ 17.4%
Total for DRF 06 - 09	1,299 (6%)	17,867 (86%)	1,559 (8%)	20,725 (100%)	+ 14.5%
Trad. Core City Centre*	1,318	20,639	1,361	23,318	-

^{*}Traditional Core City Centre = Area inside M8, West of High Street, North of the River Clyde

Dwellings (2018)

Economic Activity

Dittoiningo (201	0 ,						
Total	2,261	Total Employment	Total Buinesses	Year	Sectors of Empoyment	Count	Proportion
Occupied	2,206	9,062	217	2010	Public Admin + Defence	2,350	24.4%
Vacant	41	11,649	269	2015	Education	2,000	20.7%
Vacancy Rate	1.8%	9,644	245	2019	Retail Trade	1,050	10.9%
					Office Admin / Support	900	9.3%

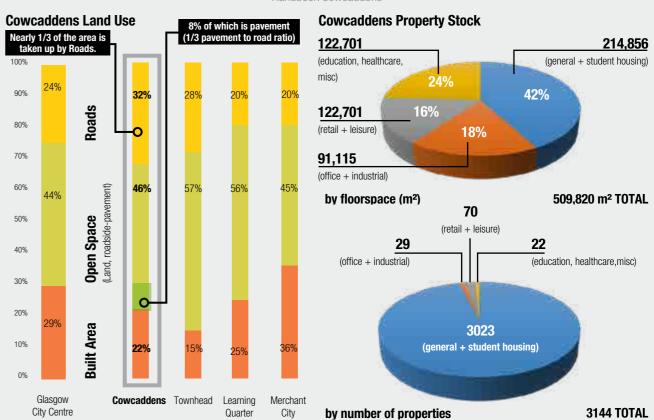
Data Source: National Records of Scotland; https://statistics.gov.scot/atlas/resource?uri=http%3A%2F%2Fstatistics.gov.scot%2Fid%2Fstatistical-geography%2FS12000049

Mode of Travel, from Census 2011 data

District	Work / Study mainly at Home	Public Transport	Motor Vehicles	Walking or Cycling	Other
Cowcaddens	15%	20%	16%	48%	1%
District	Households with no access to a car		Housholds with access to one car		ss to two
Cowcaddens	70%	26.5%		3.5%	
		26			

District Regeneration Frameworks 06-09

Handbook Cowcaddens

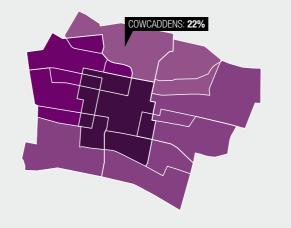


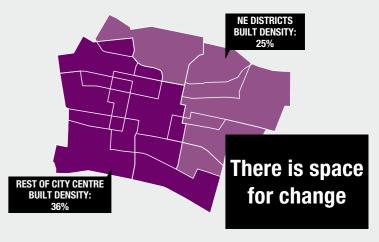
Cowcaddens has a higher percentage of open space than most City Centre Districts with low percentages of built area, leaving a lot of space for further densification and use of vacant land.

Supply	Residential	Employment		Retail + Leisure		Speciality
(on the market)	General Housing	Office	Industrial	Retail	Hospitality & Leisure	Education / Healthcare / Misc
Availability of Stock	<1%	7%	<mark>25%</mark>	<1%	0%	0%

Built density percentage (per above graph)

Source: Baseline Report Glasgow DRF 2016 Annex; all property data pre-Covid





Vacant Land Percentages

DRF area	Vacant (m2)	Derelict (m2)	Underutilised (m2)	Green Space (m2)	Total (m2)
Cowcaddens	2,510 (1.7%)	-	34,500 (4.5%)	235,000 (31%)	282,500
4 NE Districts* Total	7223	25000	116200	427600	635540 (23.4% City Centre)

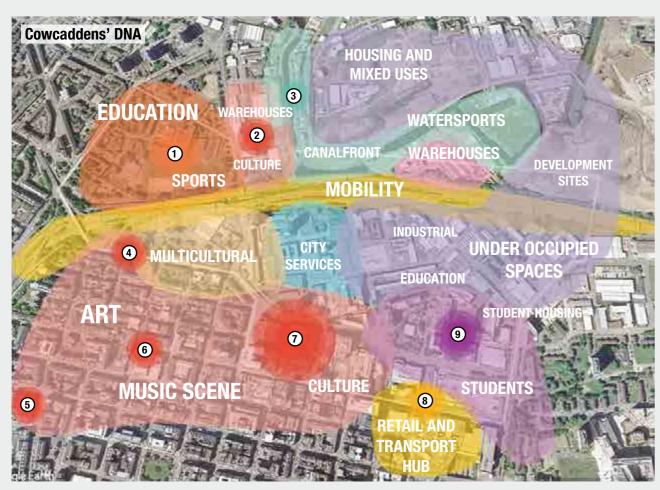
^{*} The 4 NE Districts are Districts 6-9); Cowcaddens, Townhead, the Learning Quarter and the Merchant City

Cowcaddens – Observations

Characteristics of the district

Cowcaddens is a mixed-use area, home to both a substantial number of residents as well as industry, businesses and higher education institutions. The Glasgow Caledonian University campus is located in the east, connecting towards Learning Quarter, while the district borders on the cultural cluster of Central and Sauchiehall in the south. The district is strengthening its cultural focus with the redevelopment of Stow College by Glasgow School of Art and the expanding creative guarter of Speirs Locks evolving on the banks of the the district border. Activating the canalfront is an important Forth and Clyde Canal in the north.

Large infrastructure causes major severance within the district, with the M8 cutting right through the district and Buchanan Bus Station accentuating the fragmentation between the city centre and the north. The northeast of the district is currently characterised as a zone of warehouses and vacant sites, presenting opportunities for redevelopment. New developments are in development or in preparation for Sighthill, Dundashill and Woodside, located in the north along focus point as a new and attractive public destination.



- 1 EDUCATION AND SPORTS: Primary and secondary schools and North Woodside sports facilities
- 2 CULTURE: Speirs Locks creative quarter
- 3 CANALFRONT: Regeneration projects
- 4 EDUCATION AND ART: Stow College redevelopment by Glasgow School of Art
- 5 MUSIC AND CULTURE: Scottish Opera and King's Theatre
- 6 EDUCATION AND ART: Glasgow School of Art
- MUSIC AND CULTURE: Royal Conservatoire, Theatre Royal, Piping Centre and The Herald Newspaper
- 8 PUBLIC TRANSPORT: Buchanan Bus Station
- 9 EDUCATION: Caledonian University

Problems



Massive car infrastructure dominates pedestrian connections



Poor quality and safety of pedestrian



Neglected and undervalued public space and greenspace



Car-centric instead of people-oriented



Underutilised, quiet canal



Infrastructure reigns: system-oriented, oversized, serious lack of green

Potentials



Large areas dedicated to sports



Canal upgrade/accessibility for leisure (successful watersports centre Pinkston)



Vacant land suitable for development



Assess built heritage with historic value



Regional and national bus services



National / regional train connections at nearby Queen Street Station



In this chapter the role of Cowcaddens within the wider North-East city centre is shaped. Interventions are proposed in line with four strategic themes defined in the Strategy Document. What is required to improve accessibility? What is needed for Cowcaddens to thrive as a pleasant area to live, work and visit? And how do we make this transformation happen?

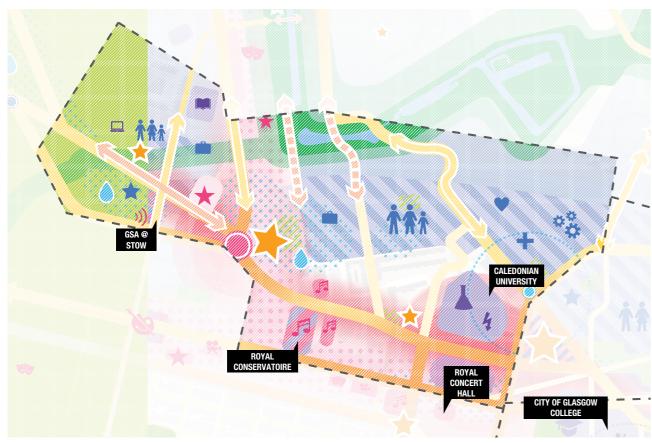
The Framework for Future Cowcaddens outlined here follows from the place vision and re-positioning of the District within the future City Centre context described in Chapter 1. The existing local contexts and conditions are summarised alongside the required large-scale strategic projects that will influence transformation of the NE Districts, and Cowcaddens in particular.

'Quick Wins' for the District clearly highlight the next steps, to enable regeneration to progress with focus and early impacts. The result of all proposed interventions are shown in a Framework depicted in a 'future vision map' showing how everything comes together. It gives an overview of the District's future vibrancy: the cultural and creative clusters, the urban production hub, Caledonian University's opened campus, the green and recreative area around Canal Park, and the main routes. 'Quick Wins' for the District to enable regeneration to progress with focus and early impacts are outlined in Chapter 4, 'Next Steps'.



Role of Cowcaddens

Position within the wider context of the City Centre



In establishing the specific development focus for each of the north-eastern districts, **it is crucial to understand what** that creates jobs, opportunities, supports enterprise, ideas their identity is, what role they can play within the and creativity. city and the region, and how each of them relates to **the neighbouring Districts.** What are the existing qualities and characteristics that set them apart, and what is the unique potential that could be unlocked?

In this way, it can be determined which projects and priorities can be taken up jointly between several Districts, and which are more local. A scenario in which overarching attributes are emphasised across several North-East Districts is deemed most appropriate.

Given their proximity and similarities, Cowcaddens and **Townhead should be regenerated in parallel** creating space for production, innovation and creative and circular economies to thrive as well as lively new places to live, work and study. Cowcaddens and Townhead both show great

potential for adapting to foster a productive urban model

By joining forces between these two Districts, this production cluster can be developed in a more integrated way. As part of this new urban production hub, close to several renowned schools and universities. Cowcaddens will be the home to a new generation of producers, creatives and other entrepreneurs.

Importantly, it will also provide new living space in the city centre – including residential amenities; not just for students, singles and couples, but also for families **and the elderly.** Furthermore, the District's key attractors in culture and education make it a regular destination for students, academics, arts and culture communities that enliven the area and enrich the local, and city economy.

Key characteristics of Cowcaddens

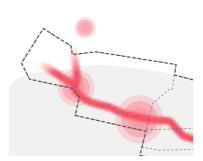
The emerging Framework for Cowcaddens brings together urban Anchors, and a rich mix of Activities brought together within a Network of streets and spaces to create a coherent and dynamic place plan for the District.





Public space

Existing open spaces such as the Canal provide an urban destination and local amenity for Cowcaddens and the wider city. Nodes and gateways within the District provide focal points in the cityscape; places that announce arrival in the District and the City Centre, Cowcaddens Cross and the M8 Viaduct create landmark spaces to activate the everyday city aid wayfinding through the city.



Hubs and Local Centres

Cowcaddens needs a focal point; a heart. Cowcaddens Cross and Cowcaddens Road can provide the basis to concentrate footfall, access and activity to redefine the District. Opening up Buchanan Cluster to the south-east will help reconnect the District in to the heart of the core city centre.

Mobility and accessibility

Cowcaddens is dominated by roads and the motorway. But it also has great public transport assets in or nearby the District. Retracing lost paths north-south can help link to North Glasgow, whilst extending the impact of the Avenues can help boost eastwest connections.



Programmatic characters

Cowcaddens has world class cultural and educational assets. Connecting these within an attractive, convivial city scape and drawing upon the local talent and creativity can help enhance the District's distinct identity. Cowcaddens has pockets of dense residential communities (e.g. Dundasvale) but lacks many community spaces or facilities. Increasing residential populations can help enhance quality of life and convenience of a compact city District.

Space to live and work

North Cowcaddens (and Townhead) have an opportunity to become a new, fresh and dynamic neighbourhood; with a blend of living, working, creative and productive spaces to enliven the city's culture and economy. Cowcaddens and Townhead can manage the impacts and benefit from the proximity to the motorway to create an exciting urban District. Chinatown adds to the area's diversity and should be upgraded and celebrated.

34

Layers of the Cowcaddens framework

(Y)our well connected Cowcaddens

Enhanced infrastructure and mobility

Upgrade urban network; restore connections, seamless infrastructure



2 (Y)our great spaces and streets

Network of public and natural spaces

Create network of strong pedestrianised and curatable public space



Integrated public transport infrastructure



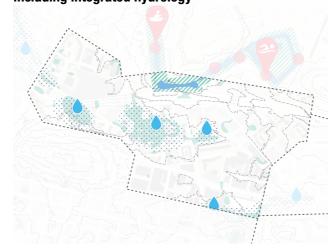
Optimised space for nature



Restore Great Streets and realise low- and slow-traffic neighbourhoods



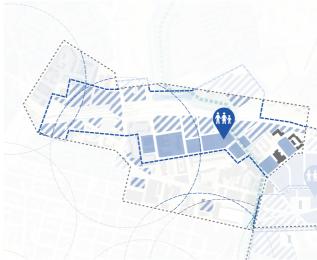
Enhance interaction with the water, including integrated hydrology



3 (Y)our thriving Cowcaddens

Intensified programme

Intensify housing: retrofit, upgrade and add

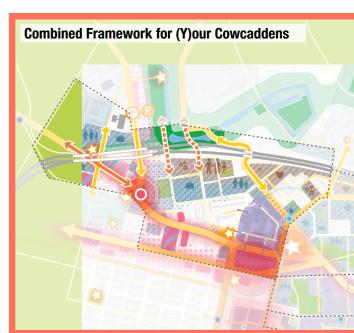


Clear programmatic zoning and activation by mixed-use



Add amenities and community facilities

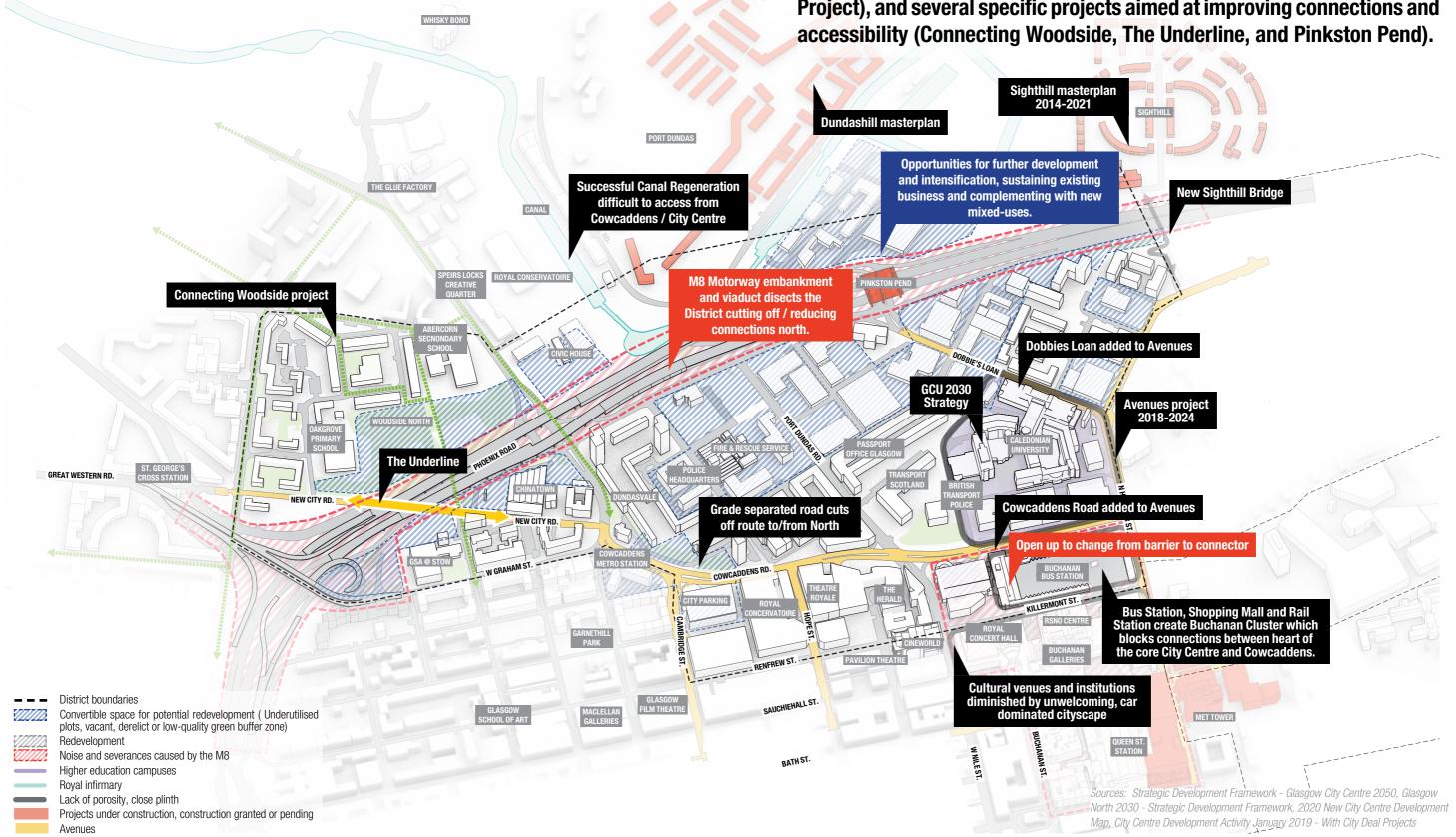




Conditions for development in Cowcaddens

Place context of the District: headline issues and planned projects

This "zero PLUS map" shows the existing situation and key issues and potentials in Cowcaddens. It also indicates planned investment and projects from the City Centre, North and the East Strategic Development Frameworks. These include housing developments (Dundashill and Sighthill masterplans), city centre-wide street transformations (EIIPR Avenues Project), and several specific projects aimed at improving connections and accessibility (Connecting Woodside, The Underline, and Pinkston Pend).



Strategic projects

Relation North West - City Centre strategic projects Strategic projects as drivers for change

0.1 Great Streets and Spaces as Strategic connections 0.2 Reinstalled High Street 0.3 Dissolving M8 Barriers

0.5 Opened-up Buchanan Cluster

1.1 M8 productive & creative City 1.2 Heart of Townhead

1.3 Knowledge cluster

1.4 The Calton / Barras

District boundaries

M8 corridors - scope for mixed uses and logistics

Transport network implementation

1.5 Culture cluster

0.4 River Park

Key development areas

Required interventions in Cowcaddens with city-wide impact

Enhance Canal Park

NEW CITY RD.

Overcome J17 barriers

Downgrade junction of the M8

Drivers for change to be upgraded: (Y)our Great Streets and Spaces as Strategic connections

Drivers for change to be upgraded :Dissolving Barriers (M8 / Junctions) Drivers for change to be upgraded :Openened-up Buchanan Cluster

Minimise M8 barrier

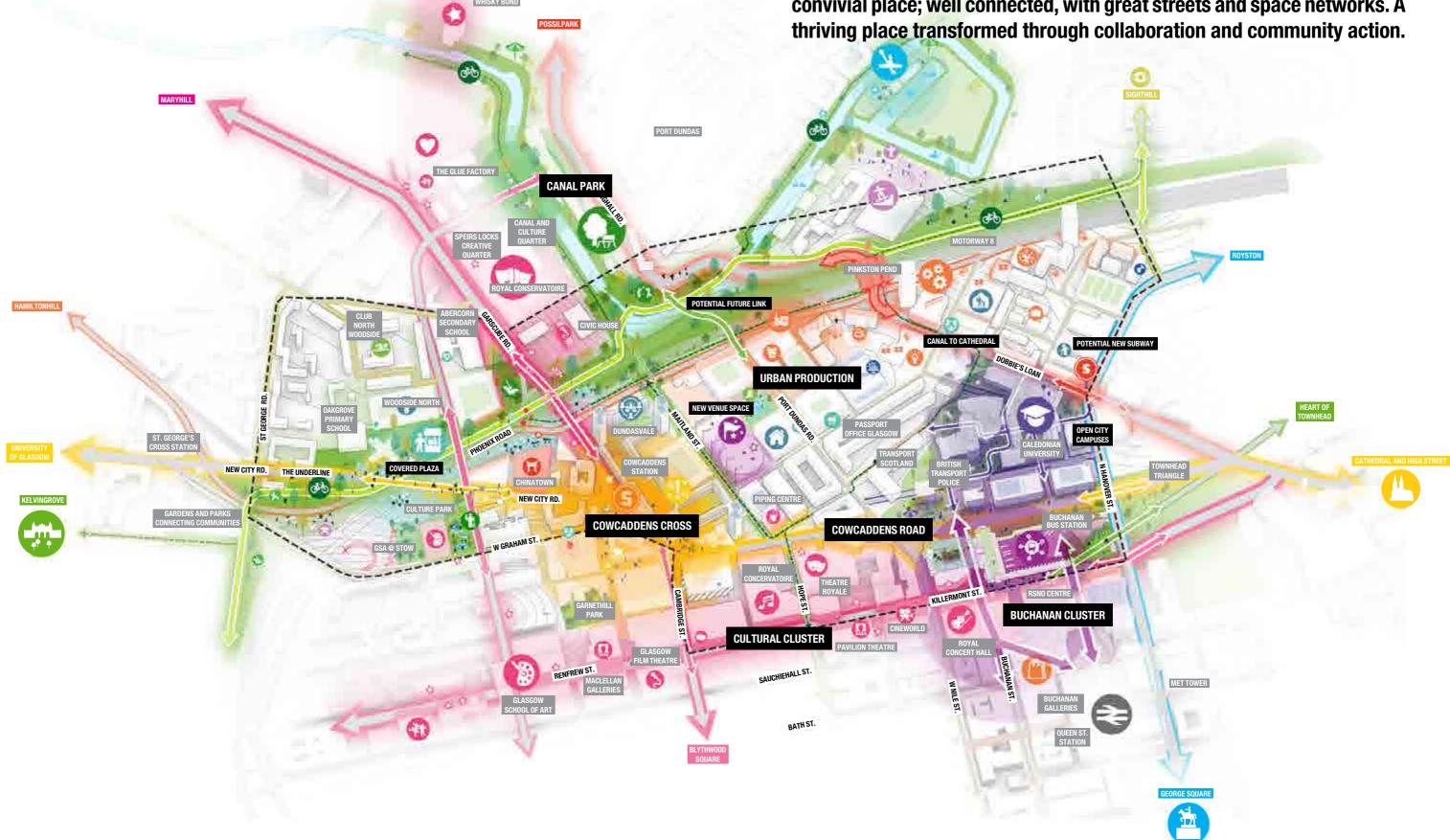
Upgrade Cowcaddens cross

There are several locations and situations of such complexity and importance for the city as a whole, that high-level strategic coordination is needed. Partnership working will be critical to achieve successful delivery and positive impacts to improve the everyday city experience and performance. Adapt surplus and underused space Downgrade junction of the M8 **Extend public transport network** Add missing link to connect to High street and medieval cluster **Upgrade Concert Square Car Park Transform Cambridge Street Car Park** To create a passage through Buchanan to connect to Learning quarter and Rottenrow garden

Future Cowcaddens' Vision

'Tourist map' with main anchors, routes and destinations

Tourist maps have a knack of showing the hierarchies of a place: highlighting key destinations and places of interest, responding to diverse districts with distinct identities, and outlining the main routes to get there. Here is the proposed Framework for Cowcaddens; introducing and describing the key attributes of the future place. It suggests a new, dynamic and convivial place; well connected, with great streets and space networks. A thriving place transformed through collaboration and community action.



(Y)our Projects and Action Plans

Hands-on series of projects and actions to achieve regeneration in Cowcaddens

With the problems and potentials, positioning, ambitions and strategic priorities for Cowcaddens defined in Chapters 1 and 2, this Chapter outlines the key projects to achieve regeneration in the district. They address important issues such as reversing the dominance of infrastructure in the District, creating a new central meeting place for the community, improving connections, softening and greening the urban landscape, and creating more space to live and work, among others.

The Chapter starts with an overview of all proposed projects for Cowcaddens, categorised following the four framework themes. Each Project Card illustrates ideas in more detail with maps and references. All projects are accompanied by an action plan, indicating a general timeline, key stakeholders, expected impact and motivations and justification. A DRF Project Scorecard is included to assess which Project delivers against key priorities.

Together, these projects show what goes where and why, suggesting who needs to work with whom and how to translate ideas into action. Importantly, it gives a clear guide for all stakeholders to contribute to (Y)our Future Cowcaddens.

The complete set of projects will enable lasting regeneration in Cowcaddens. Let's start today.

Projects overview

Strategic projects as drivers for change

(refer to Strategy Document)

SP0.1 Great Streets and Spaces as Strategic connections

SP0.2 Dissolving M8 Barriers

SP0.3 Opened-up Buchanan Cluster

1 (Y)our Well Connected Cowcaddens
Enhanced infrastructure and mobility

CC1.1 Buchanan Bus Station Upgrade

CC1.2 Untangled Motorway

CC1.3 Active Travel Networks

CC1.4 (S)low Traffic Cowcaddens Neighbourhoods

CC1.5 Revised Cowcaddens Car Parking

2 (Y)our Great Spaces + Streets
Network of public and natural spaces

CC2.1 Cowcaddens Road

CC2.2 Canal to Cathedral

CC2.3 Cowcaddens Cross

CC2.4 Canal Park

CC2.5 Avenue of the Arts PLUS

CC2.6 Vibrant Woodside Viaduct

CC2.7 Arts Gardens

CC2.8 Canal Connections

CC2.9 New Woodside Park

3 (Y)our Thriving Cowcaddens

Intensified programme
CC3.1 Cowcaddens Cultural Cluster

CC3.2 Cultural Campus Connections

CC3.3 Open City Centre Campus - GCU

CC3.4 City Centre Operational / Logistics Hub

CC3.5 North Cowcaddens

CC3.6 Major Venue / Destination

CC3.7 City Centre Living @ Cowcaddens

CC3.8 20 Min Cowcaddens

CC3.9 Chinatown

4 Transforming (Y)our Cowcaddens
Structure of public amenities

CC4.1 District Delivery Taskforce

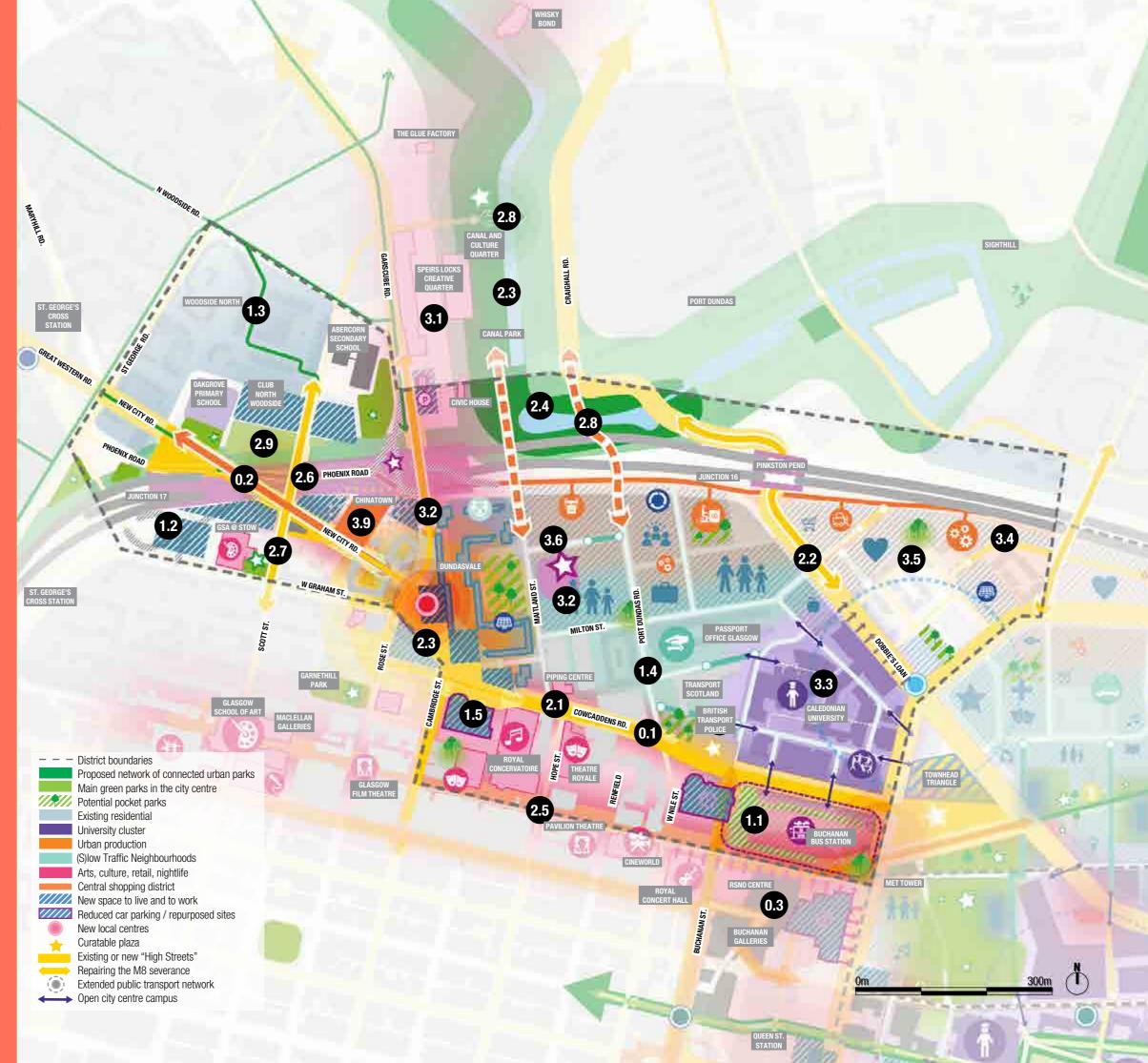
CC4.2 Community Council

CC4.3 Living Lab

CC4.4 Circular Cowcaddens

CC4.5 Cowcaddens Events

CC1.3, CC1.4, CC3.7, CC3.8 and all CC4 series projects are District-wide and therefore not annotated on Framework Plan opposite



CC1.1 Buchanan Bus Station upgrade

Reimagining the site as a mixed-use connector



Buchanan Bus Station is a nationally important hub of activity, of exchange, of sustainable transport; a focal point in the city centre that helps people go about their daily lives and offers people a high quality service and experience.

The bus station should connect people and places but instead blocks people from moving through the city block and puts people off using the adjacent streets and spaces. Rather than transport offering people an opportunity for enjoyment, it creates a hostile pedestrian environment that is dominated by transport.

All around the bus station the city is working hard to improve the pedestrian environment, and offer people better streets for walking, cycling, wheeling, and spending time. Cowcaddens Road is confirmed for Avenues funding, as is North Hanover Street and Cathedral Street, with huge investment taking place at the Met Tower nearby to improve the city centre experience. The Bus Station is a key node in this urban experience and offers an opportunity to upgrade the service provided to passengers as well as creating a dynamic and interesting destination that helps draw activity and investment north from the city centre.

The project envisages the upgrading of the bus station site, imagining it more as a building rather than surface level lot. This can be achieved through 'wrapping and capping' the block or through the wholesale reimagining of the site to welcome buses at ground floor level whilst providing a mix of uses, activities and experiences at the edges and above. Creating a consistent built frontage around the site strengthens the work being planned for the Avenues by making the streets more inviting for people and making walking or cycling a more compelling choice. The project also offers the opportunity to upgrade the bus passenger level of service by providing modernised facilities and a far better interchange and arrival experience, creating a modern long distance bus station whilst potentially separating these from local services, instead providing for local services with smaller, cleaner vehicles along priority bus corridors.

EARS

Action plan

(0) IMMEDIATE

 Engage with bus passengers to garner opinion on the experience provided by the Buchanan Bus Station, and work with SPT to identify immediate improvements to the Bus Station and environs.

(1) SHORT TERM

 Work with SPT to undertake feasibility designs and viability assessments for a reimagined bus station block, taking in the Concert Square Car Park and aligning with active travel and public transport strategies.

(2/4) MEDIUM TERM

 Develop concept and detail designs for a reimagined block that prioritises public transport and active travel, in line with Cowcaddens Road improvements, and adjacent improvements in Townhead.

(+5) LONG TERM

 Conclude construction and monitor impacts on active travel and public transport - working alongside GCC/ SPT strategy and planning to ensure appropriate bus priority measures are in place. Monitor local economic and environmental impacts.

Key stakeholders

Glasgow City Council (lead) with active travel, public transport and public open space stakeholders (e.g. SPT, bus operators, Sustrans, Living Streets etc.)

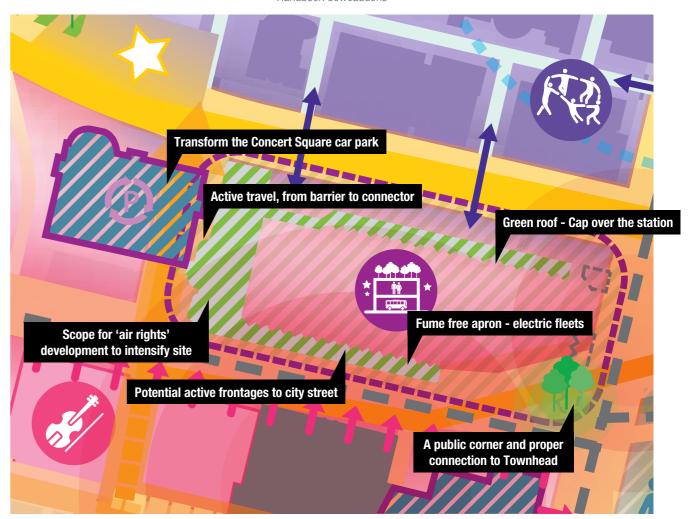
(Y)our Pedestrian and Accessibility Champion

Impact/ reach/ term

High Impact / City Project / Medium to Long Term

Justifications / observations

This project promotes public transport and better enables and invites active travel. It creates a more fitting city block for a growing city centre with increasing activity and energy moving north east. It supports the increasing of city centre population and makes for safer streets and a healthy District. The project offers an opportunity to introduce new uses in the District and reduce private vehicle use. The project responds to community feedback about dominance of transport infrastructure in and around the Bus Station by humanising streets and putting transport back as a servant to quality of life. This project would give Cowcaddens a new focal point and help to transform the city image of the local area.







CC1.2 Untangled Motorway Junctions

Breaching barriers to establish more freedom of movement between neighbourhoods



The people of Glasgow should be able to enjoy the city and all it has to offer freely, regardless of ability and the way they choose to move around - better connecting the city centre to the north and countryside beyond.

The M8 north of the City Centre is a strong barrier in the city, restricting movement of people and severing the connections between the City Centre and the north. The nature of the M8 to the north, and specifically at J17 and J16, is one of complete freedom for motor vehicles at the expense of City Centre experience and activity, with multiple lanes, access ramps and egress points for each junction interaction. This results in under-utilised land as well as creating a barrier - emotional and physical - for people trying to move between neighbourhoods and for the city moving north. Positive investment in quality places to live is happening at Sighthill, improvements at Canal Gateway, investment at the new GSA campus at STOW and the Avenues delivering better connections between the city centre and these places along the Underline and Dobbies Loan. This Avenues investment is huge and starts the process of stitching the city back together and inviting people to move about in healthier ways.

The M8 exists, and whilst some might want to wish it away it is there and offers a service to lots of people and supports the movement of goods. That being said whilst movement along the M8 is a given for now, the interaction of the M8 with the city needs to be humanised to ensure that the opportunity the M8 affords some doesn't constrain on others, or indeed the city itself. This project aims to tame the M8 junctions principally, ensuring that junctions allow access and egress on terms that favour the city first and foremost, providing for access and egress but not over-providing or duplicating and making sure that urban streets lead to simple iunctions that work for people and for city life, and only when your are on the motorway is it designed like a motorway. Slip lanes will be rationalised and brought together with redundant slips that are doubling up routes being removed or repurposed, opening up development opportunities or creating easier movement for people at the city level. Streets leading to and from the motorway will be designed as urban streets that work for cycling and walking whilst also providing vehicles opportunity to reach the motorway.

YEARS

Action plan

IMMEDIATE

 Work with Transport Scotland to undertake an accessibility audit of streets leading up to the M8, ensuring fair access for pedestrians and cyclists from all walks of life, and making sure connections across the barriers are prioritised.

(1) SHORT TERM

 Work with Transport Scotland, undertaking junction assessments with the express aim of simplifying the connections between the M8 and the city and humanising streets connecting to the junctions through conducing a Junction Rationalisation Study.

(2/4) MEDIUM TERM

- Work with Transport Scotland to design up interventions and test/model in order to identify additional measures needed to ensure successful delivery, rather than allowing the modelling to steer or dictate the design process.
- Work with landowners to undertake feasibility designs for now viable land as a result of junction interventions.

(+5) LONG TERM

 Snip the motorway junctions and humanise city streets leading to and from the motorway.
 Undertake design and delivery of new uses and programmes on now available land to further stitch the city back together.

Key stakeholders

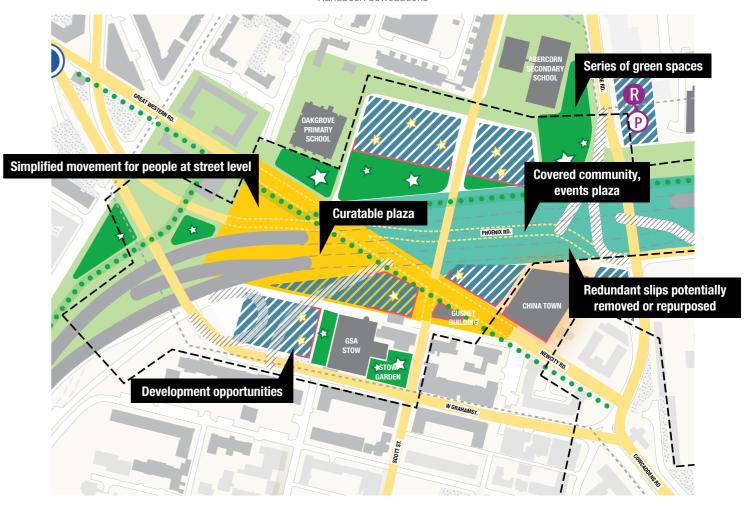
Glasgow City Council with Transport Scotland (co-leads), working with active travel, public transport, transport strategy, liveable neighbourhoods and city centre property.

Impact/ reach/ term

High Impact / City Project / Medium to Long Term

Justifications / observations

This project promotes active travel and healthier lifestyles and is supported by climate ambitions and targets, as well as previous DRFs now approved. The project will help the city thrive by unlocking development potential and better stitching city centre locations together with city region locations and residential neighbourhoods. The project responds to community feedback on the traffic-dominated nature of streets in and around the M8 as well as calls for better active travel connections through the M8 ring of steel.













CC1.3 Active Travel Networks

Making walking and cycling the preferred way to move about in the city



Glasgow benefits from a compact and dense urban core. This means it should be easy to get around in different ways during daily life, with walking and cycling easiest of all. The cities of Copenhagen, Oslo, and Rotterdam have equally dense and compact urban cores and their citizens enjoy a great quality of life in part because it is easy to walk to the shops and cycle to work, because the city invites people to be healthy with how they travel, by making it easy. Glasgow should rival these cities by offering a better quality of life.

Glasgow is turning a corner and making huge strides in its active travel network, but streets need to be further humanised. Cycling in the city does not have the same status as driving and this needs to change, with the same attention being given to the experience of cycling as has been the case for driving in the decades before.

The Avenues, Spaces for People, and Connecting Woodside represent a gear change in the way the city is designing its streets and inviting cycling but a city network is only as good as its weakest point. Glasgow's Liveable Neighbourhood programme will be crucial in delivering this world-class network but bringing all these projects together to make meaningful change requires best practice junction design and ambitious and impactful new interventions.

This projects envisages the connection of the Avenues, Spaces for People. Connecting Woodside, and Liveable Neighbourhoods to create an active travel network that is seamless and enables all ages and all abilities to choose active travel over other forms of transport. This means that walking and cycling will be the easiest option for those moving around the city centre and cycling will be a compelling choice for those commuting into the city centre from the city region along regional routes that connect to public transport. Walking and cycling in the city centre will be prioritised over vehicles in line with global best practice to make Glasgow a competitor for the city with the highest quality of life in Europe.

Action plan

(0)IMMEDIATE

• Ensure all tactile paying is to standard; ensure dropped kerbs are to standard; ensure vehicle access points and lanes prioritise pedestrians walking along the footway with vehicles having to bump up; install early release for cyclists; and give pedestrians more time to cross.

(1)SHORT TERM

- Undertake an accessibility audit of the city centre alongside a Cycling Level of Service (CLOS) and Junction Assessment Tool (JAT) review to establish a baseline of quality, based on the end user experience and map this over the full suite of active travel infrastructure improvements and projects.
- Repeat the assessment on planned infrastructure that has yet to be delivered and highlight under-performing
- · Work with colleagues to develop a joined up Glasgow city region active travel network plan alongside an action plan that highlights the most pressing and impactful projects.

(2/4) MEDIÚM TERM

- Undertake detail design and construction of key junctions and links that are under-performing to create a robust network with current infrastructure improvements.
- Undertake detail design of all links and junctions outside of committed project streams, such as the Avenues.



(+5) LONG TERM

• Roll out construction of additional links and junctions alongside planned projects, such as the Avenues to capitalise on the opportunity that Glasgow has to become a European leader in urban quality of life.

Key stakeholders

Glasgow City Council (lead) with active travel, transport strategy, and public transport stakeholders (e.g. SPT, Cycling Scotland, Active Nation Commissioner, bus operators, Sustrans, Living Streets etc.) (Y)our Pedestrian and Accessibility Champion

Impact/ reach/ term

High Impact / City Project / Short to Medium Term

Justifications / observations

This project promotes active travel and healthier lifestyles in the pursuit of improved quality of life, a cornerstone of Glasgow's ambitions to invite more and more people to live in the city centre. It creates a cleaner city with better air quality and a more democratic and fairer city with access to opportunity no longer being predicated on car ownership, when car ownership in the city is low.

Avenues - The Underline

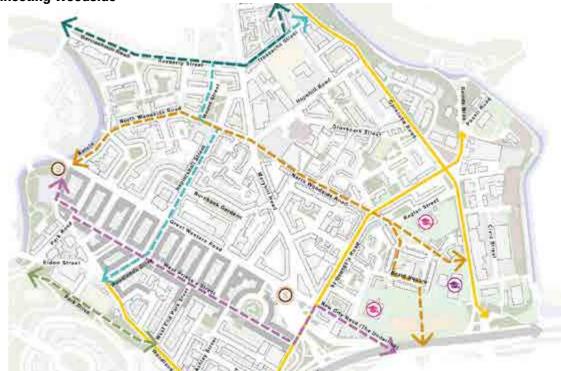








Connecting Woodside



CC1.4 (S)low Traffic Cowcaddens Neighbourhoods

Turning residential streets into places for the community to relax, play and socialise



The residential areas of Glasgow should be places of community life and community spirit, places where healthy and prosperous lives can unfold. Residential streets should be places where children can play, where parents can catch up with neighbours and where communities can come together on special occasions to celebrate.

Residential streets in the UK have seen a 30% increase in traffic in the last 10 years, due in part to technology and traffic-dodging apps and this has damaged community connectivity and increased urban loneliness. This can bring about spiralling issues affecting community safety, anti-social behaviour and quality of life.

The city's ambition to increase the number of people living in the city centre means that the city has to attract people to live here; making the city safer, more relaxing, healthier - and increasing a sense of community and relaxation. These ambitions are supported by the city centre Avenues programme and speaks strongly to the Liveable Neighbourhood programme that is being rolled out in the city region to reinforce community streets and neighbourhoods as places that benefit the communities themselves.

This project envisages the creation of a city centre with fewer and slower moving vehicles, a city centre that supports business and essential trips as well as access to every front door, but one that doesn't prioritise the through-movement of vehicles over the quality of life of residents and the child-friendliness of streets. A network of streets will be designed to allow access for all residents and deliveries with through-movement in the city centre being restricted to few streets in order that strategic road networks are used for strategic trips and local trips are enabled for walking and cycling. The creation of a (S)Low Traffic Neighbourhood between Cowcaddens Road, Kyle Street, and the M8 will allow residential streets to be places where children can play, can learn to ride a bike, and where communities can come together and relax. These neighbourhoods will be joined up through the delivery of safe and prioritised crossings over movement streets to create a large walking and cycling network whereby citizen's can walk, cycle and play on a network of quiet, residential streets.

YEARS

Action plan

(0) IMMEDIATE

- Undertake a Cowcaddens Community Network
 Planning co-design workshop to identify the ambition
 for local streets that people have as well as what
 they want to change in relation to traffic speeds and
 volumes as well as air quality and child-friendliness.
- Work with the local community to develop a network which meets their ambitions and protects them from what is damaging their streets.

(1) SHORT TERM

 Trial the Network Plan following engagement with the full community, designing interventions with the community to ensure that (S)low Traffic Neighbourhood interventions and features are fit for purpose and meet the aspirations of local people.

(2/4)

MEDIUM TERM

 Make the (S)low Traffic Neighbourhood interventions permanent through a co-design process with local people all the time building stewardship within the community to ensure successful roll out and maintenance where appropriate.



(+5) LONG TERM

 Roll out all city centre (S)low Traffic Neighbourhood interventions and connect into Glasgow's Liveable Neighbourhood programme. Monitor and improve interventions with the community.

Key stakeholders

Glasgow City Council and local communities (co-leads) with active travel, transport strategy, and public transport stakeholders (e.g. SPT, Cycling Scotland, Active Nation Commissioner, bus operators, Sustrans, Living Streets etc.) (Y)our Pedestrian and Accessibility Champion

Impact/ reach/ term

High Impact / Community Project / Short to Medium Term

Justifications / observations

This project promotes active travel and healthier lifestyles in the pursuit of improved quality of life, a cornerstone of Glasgow's ambitions to invite more and more people to live in the city centre. It creates a cleaner city with better air quality and a more democratic and fairer city with access to opportunity no longer being predicated on car ownership, when car ownership in the city is low. The project supports the city in its ambitions of inviting more people to live in the city centre as well as tackling urban loneliness and strengthening community connectedness.

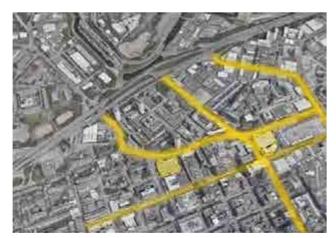






CC1.5 Revised Cowcaddens Car Parking

Making space for community life by implementing a more focused parking strategy



Car parking should be provided where helpful for people and where it doesn't hinder the experience of a place for all users. On-street parking should be minimised and restricted to disabled bays and short stay / loading. Pricing should be priced in a way that is representative of the damage done by parking to city life as well as the journey to get there.

Parking in Glasgow has proliferated to threaten quality of life and the enjoyment of the city in places. On-street parking is commonplace and often very cheap if not free and surface level parking lots are equally commonplace in the city centre.

The city's ambitions to provide more space for walking, cycling, and public transport means that space has to be found and city centre trips need to stop being induced by offering so much parking, so cheaply. Making the city centre a more inviting place to live means that air quality needs to be improved and streets need to be made safer for children and the elderly alike. Reducing the number of trips in the city centre is key to this and reducing people's ability to access parking in the centre is key.

This project envisages a re-imagination of parking in the city centre, providing parking that is necessary, where it is needed, and at an appropriate price, all the time ensuring parking supports city life and prosperity rather than dominating it. On street pay-and-display parking will be reduced over time, with local communities defining what the space should be used for - including community food growing, seating, tree planting, or play equipment for example. Off street parking locations will be rationalised with city centre locations being reprogrammed to provide more diverse land uses and activities and supporting the city in providing more houses and green spaces. City periphery off-street parking will be prioritised for parking services, connecting to the active travel network to ensure good walking links and public transport links elsewhere in the city. Surface level parking facilities will be removed and redeveloped to create diverse and energetic city blocks that support the city deliver improved quality of life.

Action plan

IMMEDIATE

- Map all on-street pay and display parking and establish a programme to reduce by 2030, working with local communities to reprogramme the space.
- Map all Council owned off-street parking garages and lots and undertake parking beat surveys citywide to establish usage and demand.

1) SHORT TERM

- Commence on-street parking reduction programme with local communities.
- Undertake feasibility designs and viability assessments for all city-centre Council owned parking garages and surface level parking lots.



(2/4) MEDIUM TERM

- Complete on-street parking reduction programme with local communities.
- Deliver interventions at key Council owned sites to reprogram parking garages and support the council in its aspirations to repopulate the city centre and improve air quality.



58

(+5) LONG TERM

· Complete city centre parking reduction strategies to create a healthier city and improve quality of life.

Key stakeholders

Glasgow City Council and local communtiles (co-leads) with active travel, transport strategy, city-centre parking, and public transport stakeholders (e.g. SPT, Cycling Scotland, Active Nation Commissioner, bus operators, Sustrans, Living Streets etc.) (Y)our Pedestrian and Accessibility Champion

Impact/ reach/ term

High Impact / City Project / Short to Medium Term

Justifications / observations

This project promotes active travel and healthier lifestyles in the pursuit of improved quality of life, a cornerstone of Glasgow's ambitions to invite more and more people to live in the city centre. It creates a cleaner city with better air quality. The project supports the city in its ambitions of inviting more people to live in the city centre as well as tackling urban loneliness and strengthening community connectedness.



















SUNDAY REVIEW / I've Seen a Future Without Cars, and It's Amazing https://www

central to a vision of a vibrant, creative District.

CC2.1 Cowcaddens Road

Promoting a new local highstreet tying together the city centre and north Cowcaddens



Cowcaddens Road needs to become one of Glasgow's Great Streets; a new 'High Street' to the northern quarter of the City Centre. Cowcaddens needs a stronger street economy and a sense of identity. In addition to Cowcaddens Cross, redefining the role, look and feel of Cowcaddens Road, will help to reposition Cowcaddens as a distinctive destination in the city and help meet local community aspirations.

Cowcaddens Road currently acts as a barrier to the city centre; it feels like it marks the northern edge of the core city centre, severing the Cowcaddens district. It is car dominated resulting in a hostile environment for walking, wheeling and cycling. Many of the buildings turn their back on the street and have inactive frontages. There are a several key landmark buildings along Cowcaddens Road, including the Theatre Royal and National Piping Centre fronting the streets. There are also key assets and sites with potential to positively contribute to transforming the street-scene including the Royal Conservatoire, Cambridge Street and Royal Concert Square MSCP sites (potential mixed-use redevelopment site), Glasgow Caledonian University campus and Buchanan Bus Station. In addition to Cowcaddens Cross there are also important north-south connections and junctions, including Hope Street / Maitland Street and West Nile Street / Port Dundas Road that should be emphasised to enhance connections to North Cowcaddens and

This project aims to capitalise on the forthcoming Cowcaddens Road Avenues / EIIPR investment to transform the street layout and configuration with more space for active travel. In addition the project seeks to improve north-south crossing opportunities and reduce design speeds for traffic. In reimagining Cowcaddens Road the image and environmental quality should be transformed by introducing street trees and greening and actively promote a street economy by encouraging the retrofit of existing frontages (RCS, GCU, Buchanan Bus Station) and mixed-use redevelopment of multi-storey car parks (MSCP) as they become obsolete to create active frontages and a vibrant new 'High Street' for the District. Cowcaddens Road should be a local focus for bringing the community and city together; augmenting Cambridge Street and Renfrew Street as a destination and part of a network of distinctive local centres.



Action plan

IMMEDIATE

- Review the EIIPR / Avenues brief for Cowcaddens Road.
- Ensure opportunities to enhance north-south connections are embedded.

SHORT TERM

- Progress the EIIPR / Avenues project, engaging with local stakeholders / landowners (including RCS, GCU, SPT, Queen Cross HA, Theatre Royal and Car Park operators).
- Develop a street economy strategy and Cowcaddens Road Design Guide / Masterplan to strengthen place identity / activity.



(2/4) MEDIUM TERM

- Implement EIIPR / Avenue investment. Design, procure, construct and monitor impacts.
- Bolster with economic, community and cultural development initiatives. Promote mixed-use redevelopment of MSCP sites.
- Encourage key landowners to upgrade / redevelop frontages (GCU, RCS etc.)



- Monitor impacts and augment with further initiatives to enhance street-scene.
- Deliver redevelopment at MSCP site and HE/FE campuses.



Key stakeholders

Glasgow City Council (lead) with active travel, public transport and public open space stakeholders (e.g. SPT, bus operators, Sustrans, Living Streets etc.) and principal landowners (GCU, RCS, MSCP, SPT owners)

Impact/ reach/ term

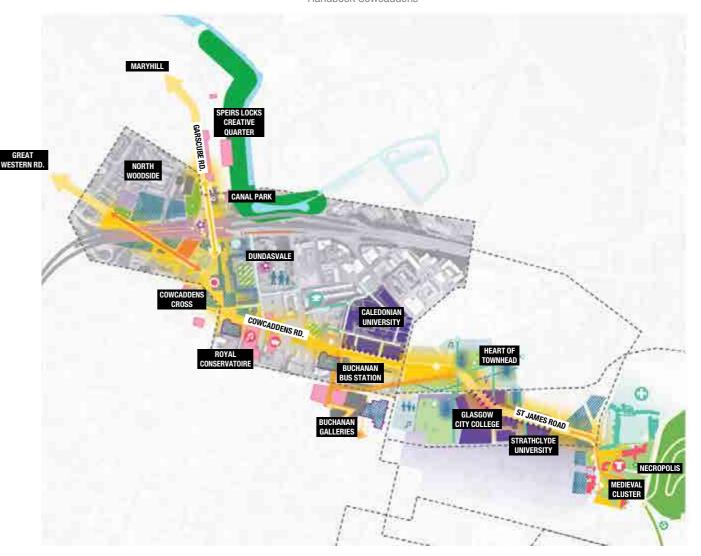
High Impact / City Project / Medium to Long Term

Justifications / observations

Urban analysis, fieldwork and consultation with local communities (resident, business, cultural) confirms that Cowcaddens Road negatively impacts and diminishes the area. It currently creates severance between the core city centre and North Cowcaddens.

Cowcaddens Road has been included in the EIIPR / Avenues programme. This investment should be the first step in transforming the functionality and image of this vital street. Public realm investment alongside a concerted, design-led redevelopment of key sites on both sides will upgrade a vital route in the city centre.

Cowcaddens Road must become an attractive link between the West End and the Cathedral Precinct / High Street.









CC2.2 Canal to Cathedral

Restoring the cross-centre connection by creating an attractive active travel corridor



Restoring routes across the NE Districts will reconnect communities and citizens with key destinations across the City Centre, and beyond. One key strategic project is to restore the connection between the Canal and the Cathedral Precinct.

The wider project ambition stretches across 3 city centre Districts (Cowcaddens, Townhead and Learning Quarter). In the Cowcaddens District this strategic route benefits from two planned projects; the inclusion on Dobbies Loan in the EIIPR / Avenues project and the Pinkston Pend upgrading the M8 underpass at Craighall Road / J16. At the moment this corridor is entirely car dominated (not least by the proximity to the M8). It is further diminished by the hostile environment with blank / inactive street frontages and challenging walking, wheeling and cycling routes. Consider omitting or time restricting on and off ramp connections to the M8 at J16, in dialogue with Transport Scotland and subject to traffic modelling.

The project envisages an active travel corridor that connects Speirs Wharf with GCU campus and on to Glasgow Royal Infirmary / Glasgow Cathedral. Beyond the redesign of the streetscape / public realm thru the EIIPR / Avenues project (wider footways, segregated cycle paths, street trees / greening) the associated transformation of street frontage requires coordination with landowners. GCU campus provides an opportunity to lead this transformation with existing or replacement buildings and new through campus routes contributing to a far more active, attractive and accessible street frontage.

Action plan

(0) IMMEDIATE

- Review the EIIPR / Avenues brief for Dobbie Loan. Coordinate with the ongoing Pinkston Pend project
- Establish early liaison with key stakeholders (incl. GCU and Transport Scotland).

(1) SHORT TERM

- Progress the EIIPR / Avenues project, engaging with local stakeholders / landowners (including GCU).
- Develop a Canal to Cathedral Design Guide / Masterplan to strengthen place identity and coordinate the implementation of the component parts of the larger project.

(2/4) MEDIUM TERM

- Implement EIIPR / Avenue and Pinkston Pend upgrade
- Design, procure, construct and monitor impacts.
- Encourage key landowners to upgrade / redevelop frontages (GCU etc.)



LONG TERM

 Monitor impacts and augment with further initiatives to enhance street-scene. Deliver redevelopment at GCU campus.



Key stakeholders

Glasgow City Council (lead) with City Deal; inputs from local landowners / building occupiers / developers /

Key Stakeholders incl. utilities companies.

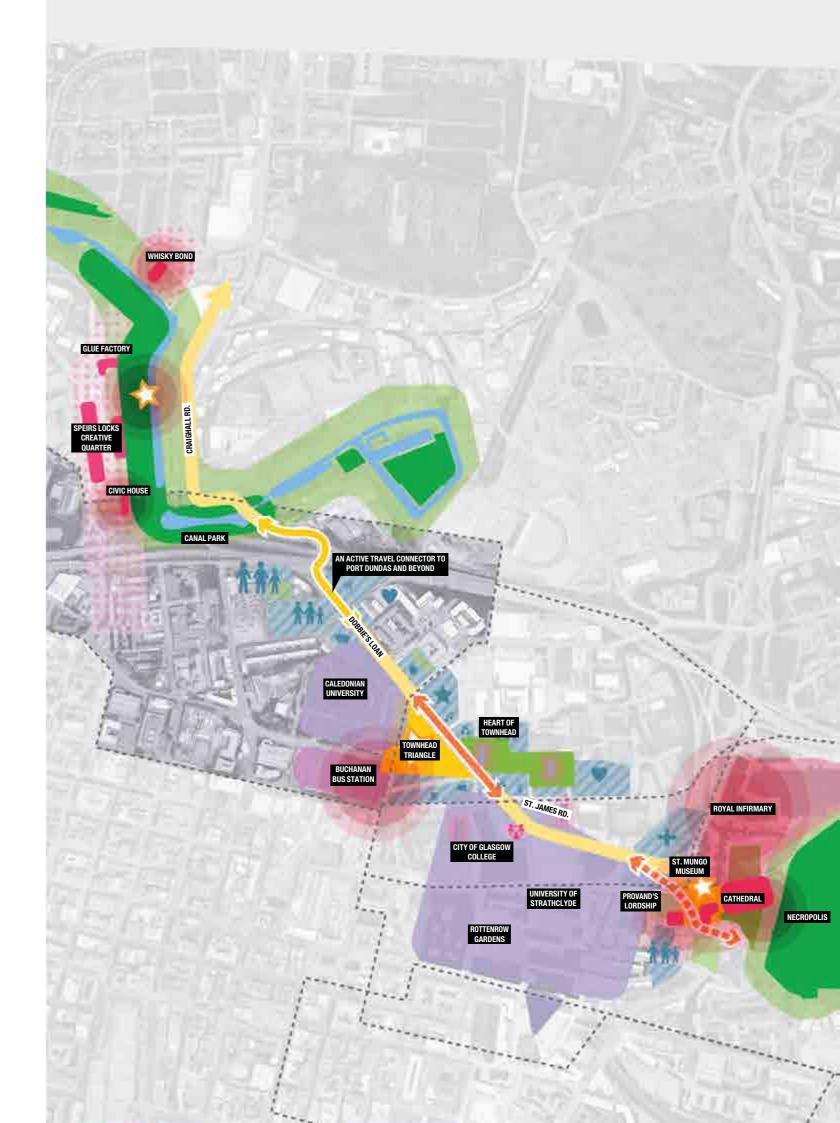
Impact/ reach/ term

High Impact / City Project / Medium to Long Term

Justifications / observations

Connecting the City Centre with communities / destinations north of the M8 is critical. The EIIPR / Avenues investment already recognises this. However, by extending the strategic ambition across the NE of the City Centre (and beyond) there is an opportunity to restore a lost and crucial connection.

The EIIPR / Avenues investment is welcomed by local stakeholders (notably GCU with their new 2030 Strategy). Using that public realm project to enable / encourage / require those landowners fronting the route to retrofit / redevelop to engage and contribute to the street scene should be progressed in parallel with the EIIPR project.



CC2.3 Cowcaddens Cross

Creating a meeting place and portal to the city at the heart of the district



Cowcaddens Cross should be the focal point of the District; a meeting point at the heart of the District and a gateway to the city centre from the north and west. Glasgow is defined by many great urban 'crosses'; where multiple streets converge to create a key destination in the city. Cowcaddens Cross should be added to that list.

The area is currently dominated by traffic and road infrastructure, notably the Cowcaddens Road viaduct / flyover which creates a grade separated junction with pedestrian underpasses. The area benefits from having the Subway Station but this is tucked beneath the viaduct and access to / from the city centre is via an Underpass that restricts seamless active travel connections.

The streets converging on Cowcaddens Cross are benefiting from investment and upgrades. The new Underline / Avenues project connecting New City Road to Great Western Road links in to Cowcaddens Cross, albeit via another Underpass that restricts walking, wheeling and cycling. Similarly improvements to Garscube Road and the 'metal petals' to the north together with planned upgrades for Cambridge Street and Cowcaddens Road through the EIIPR Avenues programme further improve active travel to Cowcaddens Cross. It is therefore important to connect all these converging enhancements with a transformative upgrade to Cowcaddens Cross.

This project envisages restoring Cowcaddens Cross as a continuous public space in the city by removing the grade separation and pedestrian / cycle underpasses and creating a pedestrian priority junction with reduced road widths and crossing distances. This could be achieved by either restoring the original topography of the site by removing the road viaduct, or by elevating the public realm to tie in with the existing road level (and the garden deck of the adjacent Dundasvale housing). It would also require and benefit from the upgrade of the Subway Station entrance pavilion and forecourt (perhaps integrated with a new cafe and/or cycle storage / infrastructure). This would create a new public space at a key location in the north of the city centre; a new gateway and destination that announces arrival in Cowcaddens.



Action plan

IMMEDIATE

- Review the scope of the EIIPR Avenues programme and scope to include Cowcaddens Cross into that
- Initiate discussion with SPT and other key
- Review implications of project with the ongoing and emerging City Centre Transport Strategy.

SHORT TERM

 Make the business case and undertake a detailed feasibility study to assess the potential to remove grade separation at Cowcaddens Cross and restoring a single, continuous public space bringing together Cowcaddens Road, Garscube Road, New City Road (Underline), West Graham Street and Cambridge Street.



(2/4) MEDIUM TERM

 Develop designs for Cowcaddens Cross, in line with adjacent Avenues projects. Progress towards construction.



(+5) LONG TERM

 Conclude construction and monitor impacts on active travel, public transport patronage, traffic management and local economic and environmental impacts.

Key stakeholders

Glasgow City Council (lead) with active travel, public transport and public open space stakeholders (e.g. SPT, bus operators, Sustrans, Living Streets etc.)

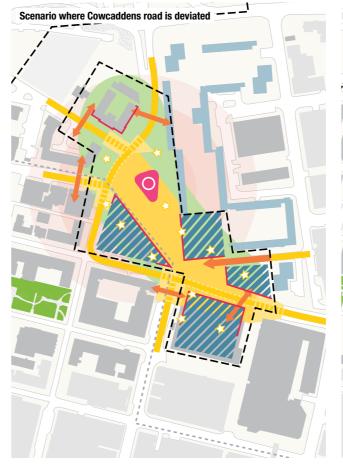
(Y)our Pedestrian and Accessibility Champion

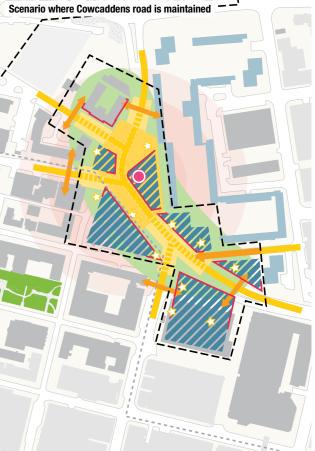
Impact/ reach/ term

High Impact / City Project / Medium to Long Term

Justifications / observations

This project promotes active travel and enhances access to public transport, creates a new open space in an area without an equivalent urban public space and announces arrival in the District and City Centre. The project responds to community feedback about the discontinuity of active travel routes (even accounting for the enhancements coming through the Avenues programme) by eliminating the 'bottleneck' created by the existing Underpasses. This project would give Cowcaddens a new focal point and help to transform the city image of the local area.











CC2.4 Canal Park

Promoting water sports and creating a canal park connected to the city



Glasgow's canal network, most notably Speirs Wharf and latterly Port Dundas / Pinkston Basin, has enjoyed a renaissance in recent years. It's a great regeneration success story, restoring activity on and along the canal. Furthermore the Smart Canal concept, contributing to the city's water and storm management system demonstrates the potential for Glasgow's green-blue infrastructure to make a significant contribution to addressing climate change adaptation.

The clustering of cultural and creative activities along the Canal, including national companies, the Royal Conservatoire as well as the Whisky Bond, Civic House and Glue Factory, has brought a buzz to the area, alongside the established activities at Speirs Wharf. The introduction of water sports at Pinkston has further added life and vitality to the area, in advance of the regeneration of Sighthill to the east and Dundashill immediately to the north.

The SDF encourages "leisure-led developments at key points along the canal, where proposals are progressed through a placemaking approach and are sympathetic to the canal environment." Going forward the area warrants further attention to enhance the destination; creating a Canal Park to attract people from across the city region to the area, provide amenity for local folk (including residents in Cowcaddens and Townhead Districts) and ensure eastwest connections between Sighthill and the West End.

Scottish Canals and Glasgow Canal Regeneration Partnership will be key partners in future deliver and the Canal Action Plan provides an overview of achievements to date and associated future plans.



Action plan

IMMEDIATE

 Establish scope for early community-led intervention for the greenspace between Garscube Road and the Canal at Civic Street. An enhanced green space connecting the city and Canal.

SHORT TERM

Develop plans for Civic Street connection. Develop business case, secure funding for larger Canal Park project encompassing the canal and green path network east of Garscube Road and encompassing Speirs Wharf, Port Dundas / Pinkston Basin and east to link to Sighthill and Bridge.



(2/4) MEDIUM TERM

Complete Canal Park designs. Install early / quick wins / prototype interventions. Secure permissions and construct.



LONG TERM

 Monitor impacts and continue to support / programme activities.



Glasgow City Council, Scottish Canals, Historic Environment Scotland (canal is a Scheduled Monument), Glasgow Canal Regeneration Partnership, Glasgow Canal Cooperative local community groups including Community Councils, local business and cultural organisations

Impact/ reach/ term

Major Impact / City Project / Short to Long Term

Justifications / observations

Capitalise on regeneration success on Canal with additional investment to encourage active travel, health, community and sports activity. Promote a new urban park destination that contributes to open space network running eastwest from Sighthill to West End and from City Centre to communities in the north.





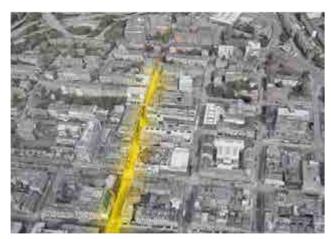






CC2.5 Avenue of the Arts PLUS

Strengthening the district's cultural heart with an interconnected programmed public realm



Renfrew Street / Killermont Street form the spine of a unique cluster of world-class cultural venues, organisations and companies which should be reimagined and promoted as an 'Avenue of the Arts'. This cultural 'High Street' of visual, performing, digital and multi-media arts should be one of Europe's great cultural destinations.

Cowcaddens has a remarkable cluster of cultural venues and institutions of international standing. Many of these organisations are located on or near Renfrew Street / Killermont Street. However this street / axis is (largely) traffic dominated and of poor quality in terms of public realm, urban environment and active frontages.

The venues, institutions and companies present on or near this Avenues of the Arts include; Glasgow School of Art (GSA), Glasgow Film Theatre (GFT), Royal Conservatoire Scotland (RCS), Scottish Opera, Theatre Royal, Pavilion Theatre, Cineworld, Glasgow Royal Concert Hall and the RSNO.

In parallel with enhanced collaboration and coordination between these organisations the public realm / streetscape should be redesigned to transform the place-setting, enhance physical connections between venues / teaching / production and provide an outdoor showcase for the cultural activity in the area. The enhancement of the streetscape should be preceded by (and dovetail with) a collective effort to promote / brand the place as one of Glasgow's (and the UK's) great cultural clusters. In tandem with other EIIPR / Avenues projects this public realm enhancement would rebalance the allocation of space in favour of walking, wheeling and cycling. It would also be expected to be the physical manifestation of a wider culture-led regeneration of the District, including the adjacent Sauchiehall Street and Cowcaddens Road areas. Moreover it would be the catalyst for improvements / investment to the street frontages (e.g. RCS) and showcase the final position regarding Mackintosh's GSA Building.

See also (Your Cowcaddens Cultural Quarter and (Your Cultural Campus Connections Project Cards and the Sauchiehall & Garnethill DRF.

Action plan

(0) IMMEDIATE

- Seek to restore a coalition of willing partners to consider the Cowcaddens Cultural Cluster more widely, and the Avenue of the Arts (AotA)
- Start to develop a business case / scope for short and long term interventions.

(1) SHORT TERM

- Consider ways to pilot / trial repurposing the streetscape with a series of post-Covid cultural
- Make the business case / prepare feasibility to develop an AotA proposition (learning from previous



(2/4) MEDIUM TERM

 Design, procure start to construct streetscape enhancements.



LONG TERM

- Complete construction and monitor impacts.
- Develop on-street events / cultural programme.

Key stakeholders

Glasgow City Council (lead) - with key EIIPR stakeholders. Cowcaddens Cultural Cluster Coalition (incl. GSA, GFT, RCS, Glasgow Life, National Companies)

Impact/ reach/ term

High Impact / International project / Medium Term

Justifications / observations

Potential Project Partners (incl. RSC and GSA) have declared renewed interest in progressing and promoting an Avenue of the Arts. This project would be emblematic of a wider initiative to sustain a coordinated culture-led regeneration in the Cowcaddens District. Successful delivery would significantly enhance the quality of the cultural experience, attract footfall and help drive culture-led regeneration in the wider area. In tandem with streetscape enhancements it would be hoped / expected that the cultural partners would seek to contribute to the street-scene with improvements fronting the Avenue of the Arts (notably RCS) and encouraging other landowners to invest accordingly.





Theatre Royal



Royal Conservatoire



Glasgow School of Art



New York Lincoln Centre square



New York Lincoln Centre



CC2.6 Vibrant Woodside Viaduct

Bringing back lost connections and creating a unique covered plaza for the city



The M8 Viaduct creates one of the largest publicly accessible covered spaces in Glasgow. The Woodside Viaduct presents an opportunity to transform a space that currently separates communities into one that brings them together.

At present the Woodside Viaduct and Phoenix Road (between The Underline and Garscube Road / Metal Petals) creates severance between Garnethill / Cowcaddens and Woodside to the north. The area is traffic dominated with noise and fumes from traffic at grade and overhead. Pedestrians and cyclists are relegated to a subterranean underpass to move North-South. If the motorway is to remain for some time to come we need to dissolve the barrier it has created between the city centre and north Glasgow, mitigating issues of severance.

The Underline project connecting New City Road and Great Western Road will start to repair connections lost when the motorway was constructed. Repairing lost connections east along Phoenix Road by reducing traffic speed, enhancing (feature) lighting and creating at grade crossings with shorter distances would help encourage more active travel across the area, day and night.

This could also create an attractive and dynamic covered urban destination venue (beneath the motorway viaducts) for community / arts festivals / events and markets. This would create a unique local and regional destination benefitting from the proximity to Chinatown, GSA and an array of cultural venues / producers / creative practitioners active in the immediate vicinity.

Action plan

IMMEDIATE

- In parallel with the EIIPR Avenues / Underline project undertake a strategic review of the impact of reducing traffic and enhancing pedestrian and cycle priority on
- Contact Transport Scotland and make the business case to undertake a feasibility and impact study.

(1) SHORT TERM

- Commission and undertake Woodside Viaduct / Phoenix Road improvement study - verifying the costbenefit of new active travel connections and covered open-air venue.
- Assess impact and commission design project.
- Undertake Experimental Traffic Regulation Order and instigate test events to demonstrate scope for change.



MEDIUM TERM

• Design, procure and construct. Implement in phases in tandem with works to The Underline / Connecting Woodside.



(+5) LONG TERM

 Monitor impacts over long term (including events programme) and make adjustment accordingly.

Key stakeholders

Glasgow City Council (lead) - with Transport Scotland and key EIIPR stakeholders including Sustrans.

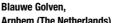
Impact/ reach/ term

High Impact / City Centre Project / Medium Term

Justifications / observations

This project emerges directly from public consultation with local residents and businesses and would capitalise on The Underline and Connecting Woodside initiatives already being delivered in the area. Improving the everyday active travel connections beneath the Viaduct would help heal the severance experienced daily by local people passing through the area.

Bringing forward a wider project to enhance the space beneath the M8 to create an open air community space / venue for events and markets also responds to suggestions emerging through consultation. This would give the local community and economy a unique venue to support events / markets with a regional reach. It would also responds to the desire for open air / sheltered venues post-Covid and make good use of existing urban infrastructure.





Superkilen,



Allen Parkway bayou trails, Houston (US)



Kleinpolderplein, **Rotterdam (The Netherlands)**



Superkilen, Copenhagen (Denmark)







Skatepark under freeway (Stockholm)

Lange Voorhout outdoor expo (The Hague)





Occupied underpasses that are pedestrian and cycle friendly



72

CC2.7 Arts Gardens

Embedding GSA at Stow within a halo of quality open and greenspaces with public art



GSA @ Stow provides a great cultural and educational anchor activating the western edge of Cowcaddens. The extensive open spaces can provide a highly visible open-air venue for the preparation, production and presentation of art; showcasing GSA to the city, the Underline (and M8). Creating an Art Garden with routes for the public to wander through the art campus would enliven the area, embed GSA in Cowcaddens and announce Cowcaddens as a hive of creativity and culture.

It is great that GSA has such a visible presence in Cowcaddens. The local area lacks quality open spaces and the community would greatly benefit from some (restricted?) access to an open green space / garden. The extensive GSA car park and sloped soft landscaping presents a range of possibilities to make and present all art forms. The surrounding streets (Shamrock Street / New City Road) should also be considered opportunities for GSA to interact with and enliven with art and events, to create a cultural halo effect around the Stow campus that's distinctive.

Mitigating the impact of the M8 viaduct with tree planting warrants further investigation. The Underline to the north creates a potential new 'front door' for GSA @ Stow, as does the link south to Scott Street (via the new Pelican crossing) to the remainder of GSA's Garnethill Campus.

See also (Y)our Cultural Campus Connections.



Action plan

IMMEDIATE

- Commence discussions with GSA to establish future plans for the Stow Campus.
- Test opportunities to support creative and community activities to occur within the open spaces around

(1) SHORT TERM

 Consider test / trial events and activities (Open Air Cinema, community garden, events / performances) and start to develop a brief / design concepts (involving GSA students?)



(2/4) MEDIUM TERM

 Design, procure, construct and monitor the impacts of establishing an Art Garden at Stow.



(+5) LONG TERM

 Long term cycle of review / monitoring of impacts as cultural and educational programme matures /



Glasgow School of Art - with Glasgow City Council and local community / civic groups

Impact/ reach/ term

High Impact / Local Project / Short to Medium Term

Justifications / observations

There is a marked lack of quality public open space in Cowcaddens, especially green space. GSA's site at Stow presents an opportunity for reciprocal benefits for the Art School and the local community. The extensive (and as modal shift occurs - increasingly redundant) car park has great potential to be a great educational asset and community amenity.

Opening up routes in to and across the Stow campus can also assist in making physical links to the rest of the GSA Estate (and other neighbouring cultural destinations) and create convenient routes for local everyday trips.













CC2.8 Canal Connections

Creating continuous green East-West routes from Sighthill to Woodside and West End



Great connections between Cowcaddens and the Canal District to the north will benefit both areas. The revitalisation of the Canal has been a regeneration success story and linking that back to the City Centre can help to boost the next steps in both areas.

Cowcaddens was established as a village serving and served by the Forth-Clyde branch canal. Restoring and enhancing this connection is vital to maintain the regeneration momentum at Speirs Wharf / Port Dundas and help drive change in Cowcaddens itself.

Speirs Wharf / Port Dundas has many significant cultural and sports facilities and improving active travel access will ensure enhanced accessibility from the City Centre; creating a network of destinations and cultural anchors across Cowcaddens. North-South connections are challenging due to the M8 embankment east of Garscube Road. Notwithstanding the success of the 'Metal Petals' and ambitions for further enhanced routes (see Canal to Cathedral Project Card) further enhancements are needed. Moreover there is the possibility of creating continuous green East-West routes from Sighthill to Woodside and the West End.

On this basis this project envisages (in order of priority and increasing difficulty):

- Enhancing the sloped greenspace between Garscube Road and the Canal Basin to improve walking, wheeling and cycling access and create a quality green space adjacent to the Civic House.
- Enhancing the East-West active travel connections parallel with the M8 between Sighthill and Woodside (including reducing traffic severance on Garscube Road and the Roundabout at Phoenix Road / Dobbies Loan and ultimately restoring at grade crossings in all directions)
- Exploring the possibility of augmenting the Metal Petals and Pinkston Pend projects with pedestrian / cycle connections over / under the M8 at the end of Port Dundas Road and/or Maitland Street. Both are immensely challenging but warrant investigation as the next phase of improved connections beyond the M8.



Action plan

IMMEDIATE

• Explore the possibility of some early action to enhance the active travel route from Garscube Road / Metal Petals all the way to the Canal Basin. This is a potential

SHORT TERM

- Develop the business case for the three component parts of the projects in order of priority.
- Engage with local community and Scottish Canals about the enhancement to the greenspace at Civic House.



(2/4) MEDIUM TERM

- Design, procure and implement public realm / park enhancements at Civic House.
- Progress and implement the East-West active travel enhancements from Sighthill to Woodside.
- Review the emerging Transport Strategy to test the prospect of downgrading Garscube Road and Roundabout and develop business / traffic management
- Test technical feasibility of Maitland / Port Dundas connections.



LONG TERM

- Implement changes to Garscube Road / Roundabout to
- Progress further North-South connections as deemed

Key stakeholders

Glasgow City Council (lead) - with Scottish Canals, Transport Scotland, local landowners / business and community groups.

Impact/ reach/ term

High Impact / Local Project / Short and Long Term

Justifications / observations

The local community highlighted the need for enhanced walking and cycling connections to the Canal which is seen as the only positive open space environment nearby Cowcaddens. The benefit to enhancing East-West active travel connections is self evident and would capitalise on the investment being made in Connecting Woodside and the new Sighthill Bridge. The new North-South connections suggested as challenging (due to the M8 and topography) should not be dismissed until assessed in greater detail. If viable they would open up North Cowcaddens and the City Centre. Spatial connectivity analysis confirms the significant potential benefit if these were implemented.







CC2.9 New Woodside Park

Imagining a new urban park as a quality destination for sports, play and community



A new Urban Park at Woodside would create a high quality open space destination providing enhanced sports, play and green space amenity for the local community and the City Centre / North-West Glasgow. In combination with a Woodside Viaduct Open-Air Events / Market venue it would transform the connections / interface between Woodside and the City Centre.

The existing open space is used as a through route to/from the City Centre. The existing open space is overlooked by the Woodside Viaduct to the south, with housing to the north and schools east and west. The enclosed sports pitch is reasonably well used. Otherwise the area is overgrown and under-used.

The Connecting Woodside initiative will improve some of the active travel routes across the space. These need to be implemented and extended. The remainder of the space should be re-planned to create more active travel options, space for community gardens, sports, play, leisure and enhanced biodiversity. To enhance the place-setting it may be that there is scope to frame the open space with new development (and upgrade the schools campuses too?).



Action plan

IMMEDIATE

- Support the delivery of Connecting Woodside.
- Confirm the role of the Park within a city-wide green infrastructure network (per Open Space Strategy).
- Explore the possibility / interest in community gardens / stewardship for part of the site.

(1) SHORT TERM

- Develop a business case to develop a landscape plan for Woodside Park.
- Develop a landscape plan (and masterplan / development briefs for any new development plots (incl. schools upgrades).

(2/4) MEDIUM TERM

- Complete Connecting Woodside.
- Procure and construct Woodside Park (phased) approach).



LONG TERM

- Finalise implementation of the Park.
- Conduct review / monitoring of impacts as each phase is delivered



Glasgow City Council with Queen Cross Housing Association, GCVGN and local community councils.

Impact/ reach/ term

High Impact / District Project / Medium to Long Term

Justifications / observations

Local residents welcome the proximity of green open space, but are disappointed by its current condition. The lack of quality parkland, sports and play facilities in the north of the City Centre could be addressed by providing a new Urban Park in this location. It would also make a significant contribution to a continuous biodiversity and active travel network (incl. Connecting Woodside) extending across the NE City Centre Districts, and beyond.



3 (Y)our Thriving Cowcaddens

Intensified programme

CC3.1 Cowcaddens Cultural Cluster

CC3.2 Cultural Campus Connections

CC3.3 Open City Centre Campus - GCU

CC3.4 City Centre Operational / Logistics Hub

CC3.5 North Cowcaddens

CC3.6 Major Venue / Destination

CC3.7 City Centre Living @ Cowcaddens

CC3.8 20 Min Cowcaddens

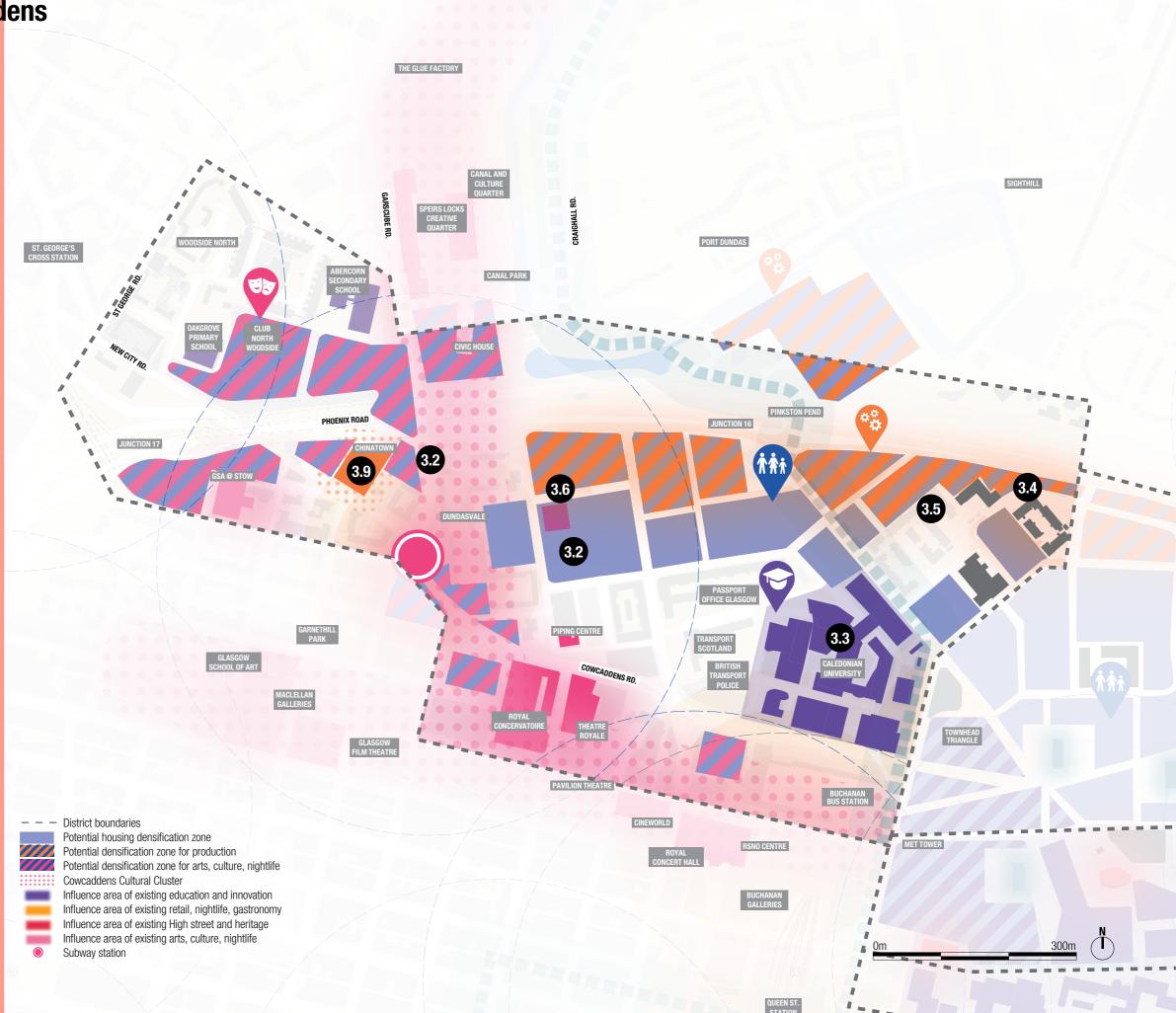
CC3.9 Chinatown

Cowcaddens has amazing existing assets. It has local residential communities in Dundasvale and Woodside. It has a great cultural scene of international renown with two global leading creative institutions at GSA and RCS and an array of great venues in the area. It has a compact University campus as GCU — a University of the Common Good; driving social innovation. It has Scotland's original Chinatown. And it benefits from proximity to local and national transport infrastructure enabling it to contribute to the metropolitan and national economy by fusing access with the amazing array of cultural and social innovation and talent already here.

By using and building upon existing strengths, Cowcaddens could thrive, prosper and help drive future change for the wider NE city centre Districts. Culturalled regeneration, connecting networks of creative industries, practitioners and pioneers whilst promoting Cowcaddens as one of the hotbeds of culture, arts and performance in Europe is an exciting prospect. Ensure GCU continues in its mission to have positive impact for the common good is key; opening up the campus physically and ensuring, through applied research, that the expertise can outreach and collaborate with positive community impacts.

Cowcaddens can also combine it's locational advantage as well as the availability of local expertise and space to adapt (notably along the motorway corridor to the north) to become a new urban Productive Zone contributing to a green recovery, circular economy, remanufacturing and pioneering Industrial Revolution 4.0 here in Glasgow.

Retrofitting and repurposing vacant and under-occupied space should be prioritised to intensify mixed land uses, including new mixed tenure city centre living and associated community infrastructure.



CC3.1 Cowcaddens Cultural Cluster

Promoting this hub of cultural destinations of significance both locally and (inter)nationally



Cowcaddens boasts an array of remarkably diverse and high quality cultural venues, institutions and companies of international standing. This cultural cluster can help drive the local economy and post-Covid recovery enlivening the everyday city with cultural assets of national and international significance. To do this all parties should be encouraged to contribute to a Cultural Coalition to help coordinate and deliver small / quick wins and large / complex initiatives - physical and non-physical interventions.

In the past there has been a concerted effort to promote a 'place-based' approach to coordinating cultural organisations in the area. The formal and informal networks between the array of cultural organisations remain but need to be marshalled to restore focus, purpose and momentum. Recent interaction has been subsumed within wider economic development initiatives; diluting the cultural emphasis.

Cowcaddens (alongside Sauchiehall District and Speirs Wharf) is at the physical epicentre of this cluster of institutions that includes RCS, GSA, Theatre Royal, National Piping Centre, GFT, Pavilion Theatre, Cineworld, Royal Concert Hall, RSNO, Scottish Opera, National Theatre and many others. There is scope to promote, brand and showcase the area as a cultural destination of international significance (on-line and physically) - and for this coordinated approach to also extend to local community outreach / interface, supporting a renewed culture-led street economy in 'High Street' environments, occupying under-occupied / vacant space across Cowcaddens (and beyond) and, ultimately, in an Avenue of the Arts (see Project Card).

Time to celebrate Creative Cowcaddens.



Action plan

(0) IMMEDIATE

- Convene exploratory meeting(s) to reaffirm the network / intent across all parties.
- Establish a network / governance structure that is flexible / agile and able to develop quick wins and longer term strategy.
- Trial some interventions / events to test partnership working.

1) SHORT TERM

- Formalise a Cowcaddens Cultural Cluster / Coalition to coordinate soft and hard (physical) projects.
- Develop a business case for a dedicated post (perhaps via a Cultural BID or similar).



MEDIUM TERM

 Develop and implement a local strategy that seeks to promote the area as a cultural destination (e.g. umbrella website with events programme, reactivation fund for vacant spaces, place-based cultural events programme).



(+5) LONG TERM

Monitor impacts and develop programme, networks, branding etc.

Key stakeholders

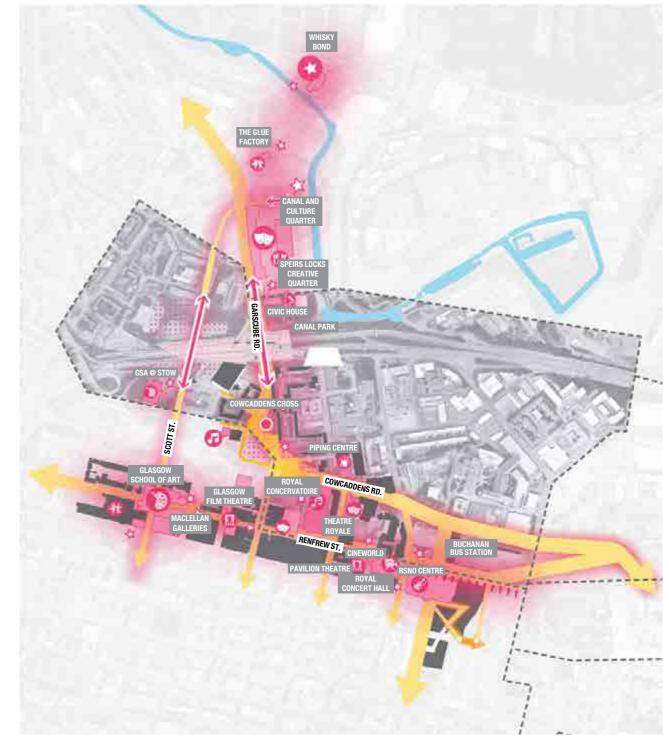
Glasgow City Council, Glasgow Life, Creative Scotland, Glasgow Canal Cooperative, all organisations mentioned and any others deemed necessary to progress

Impact/ reach/ term

High Impact / City Project / Short to Long Term

Justifications / observations

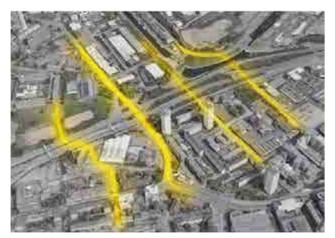
The cultural assets in the area are well known, but previous attempts to convene and coordinate a coalition for collective action have not been able to flourish. Notwithstanding this, there is widespread interest amongst potential partners (notably RCS and GSA) to progress / explore possibilities - both short term / quick win impacts and a longer term repositioning of the District as a major cultural destination. Both short and longer term ambitions can provide the area with a distinctive offer which could sustain a post-Covid recovery. The initiative was strongly supported by partners, and by local resident / business community that were consulted.





CC3.2 Cultural Campus Connections

Celebrating and accelerating creativity in the district with enhanced North-South connections



Creating a network of cultural routes tracing across Cowcaddens to Speirs Wharf / Locks will ensure the existing network of educational and production facilities becomes an increasingly powerful driver for change in north Glasgow.

From their Cowcaddens base the Royal Conservatoire (RCS) have Wallace Studios on Garscube Road. Scottish Opera and the National Theatre also have a presence either side of the Canal at Speirs Wharf. In addition the Whisky Bond, the Glue Factory and Civic House are further additions to the city's vibrant creative and cultural scene. This northward shift has been further bolstered by GSA taking occupation of the former Stow College building.

In addition to the well established (though underplayed) array of venues and institutions located along the Avenue of the Arts (Renfrew / Killermont Streets - see (Y)our Cowcaddens Cultural Cluster and Avenue of the Arts Projects Cards) there needs to be an enhanced series of North-South connections linking the Cowcaddens and Speirs Wharf / Canal District (see (Y)our Canal Connections). These should provide a range of active travel routes that are safe, attractive and celebrate the culture and creativity of Cowcaddens - linking RCS, GSA and the Avenue of the Arts with North Cowcaddens and the Canal District.

Action plan

IMMEDIATE

• In parallel with initial discussions around Cowcaddens Cultural Cluster and Canal Connections consider scope to develop a series of creative / cultural paths across the District.

(1) SHORT TERM

- Develop an Art Strategy to ensure progress of enhanced / new active travel routes across the District celebrate and are enlivened by the creativity and culture of
- Trial / test events to promote / develop / implement the



(2/4) MEDIUM TERM

Implement Public Arts Strategy.



Key stakeholders

Glasgow City Council, Royal Conservatoire, GSA and partners (see list) from Cowcaddens Cultural Cluster

Impact/ reach/ term

Medium Impact / District Project / Short to Medium

Justifications / observations

Supporting the interaction of creative / cultural institutions present in the area was felt to be important in consultation with representatives of the cultural community. Providing safe and attractive routes for the public, and staff / students of the various institutions was felt to be important to foster and encourage more interaction and increased footfall between the various anchor institutions / venues across the District.











CC3.3 Open City Centre Campus - GCU

Enabling public access through the campus grounds and inviting the city in



To maximise the wider benefit of the concentration of HE/FE institutions located in the City Centre each campus should be well integrated into the cityscape. Improving connections to and through these City Centre campuses, including GCU in Cowcaddens, will ensure they are well integrated into the everyday experience of the city; benefiting the University (students and staff), local communities and the City.

As with other major campuses in the City Centre the GCU campus is not yet fully integrated in the urban context. The hostile streetscape environment surrounding the GCU campus has contributed to this sense of isolation.

GCU have made significant investment in creating an attractive network of public realm / garden spaces on campus which is welcome and to be encouraged. GCU have recently agreed their 2030 Strategy and there is an excellent opportunity to seek to incrementally reinstate / provide new connections across and beyond the GCU campus.

Developing a campus masterplan that dovetails with, and capitalises upon, the inclusion of Dobbies Loan and Cowcaddens Road into the EIIPR Avenues programme (see Canal to Cathedral and Cowcaddens Road Project Cards) is of paramount importance. This is in addition to the inclusion of North Hannover Street as an EIIPR Avenue. Ensuring any future redevelopment of buildings on campus contributes positively to these perimeter streets, and enables public access through the campus, is crucial to seamlessly integrating GCU into the cityscape.

Any future redevelopment of the corner site at Port Dundas Road (currently British Transport Police) will also have a significant impact on the GCU campus and its interaction with the wider City Centre. Enhancing routes south across Buchanan Bus Station and the 'Buchanan Cluster' (incl. Galleries / Queen Street Station) are also of utmost importance to enable the GCU campus to fulfill its potential and be well connected.

We feel welcome to stroll through the University quarter

Action plan

(0) IMMEDIATE

- Maintain dialogue with GCU about the preparation of a campus masterplan.
- Coordinate with early work on the EIIPR Avenues.

SHORT TERM

- Partnership working with GCU to develop / finalise campus masterplan.
- Design EIIPR Avenues in tandem with future campus
- Ensure positive contribution to local / city connections.

(2/4) MEDIUM TERM

 Construct the EIIPR Avenues and commence delivery of GCU Campus masterplan.

(+5) LONG TERM

 Continue to implement GCU Campus masterplan and monitor impacts on and outwith campus.

Key stakeholders

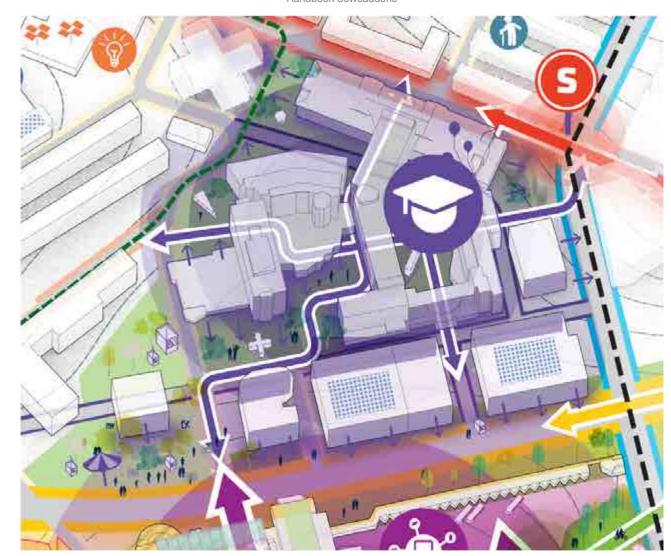
GCU with Glasgow City Council, Glasgow Life.

Impact/ reach/ term

High Impact / District Project / Long Term

Justifications / observations

Many consultees, including GCU, note the barriers that existing across this part of Cowcaddens. The benefit in having GCU in the area is widely appreciated. Many citied the severance and negative impression that Cowcaddens Road and Dobbies Loan create and the need to enhance the quality of public space in the wider locality. Capitalising on recent and planned on campus development, and the EIIPR Avenues and Buchanan Galleries investment, is very welcome, presents a positive opportunity for all stakeholders and requires coordinated effort and partnership working.













CC3.4 City Centre Operational / Logistics Hub

Providing a back office to support city centre services, production and distribution



City Centres need a 'back office' function providing operational and logistic support in a smart and responsible manner. Cowcaddens has provided that function (note the cluster of blue-light services on Maitland St / Port Dundas Road). Going forward Cowcaddens can provide a base for 'Last Mile Logistics' and other 'back office' / operational functions to support a zero carbon / circular City Centre economy.

This could involve retaining and upgrading the emergency services base (perhaps co-located) in the District, providing a dedicated City Centre Last Mile Logistics hub (benefitting from proximity to the M8) or trialling / piloting Circular Economy remanufacture (see (Y)our Circular Cowcaddens Project Card). This could be integrated within a redefined, mixed-use Productive District (see North Cowcaddens Project Card).



Action plan

(0) IMMEDIATE

- Engage Emergency Services in discussion around future operational plans to serve the City Centre
- Assess current plans for City Centre last mile logistics and compatibility for Cowcaddens.

SHORT TERM

 Progress outcome of initial enquiries re Emergency Services and Last Mile Logistics and progress thru feasibility study / business case.

(2/4) MEDIUM TERM

• Implement outcome of feasibility / business case work - new City Centre Logistics Hub and/or Emergency Services Hub.

(+5) LONG TERM

 Monitor impacts and roll out additional facilities if deemed necessary based upon increasing City Centre population etc.




Glasgow City Council - with Emergency Services, Circular Glasgow and potential Last Mile Logistics Hub operators

Impact/ reach/ term

Medium Impact / City Centre Project / Medium to Long

Justifications / observations

Cowcaddens has long served a 'back office' function for the wider City Centre. The area has space to provide a decarbonised Operational / Logistics Hub - providing a base for the distribution of supplies to City Centre businesses and residents, as well as a coordinated and modern base for Emergency Services.



CC3.5 North Cowcaddens

Transforming the area into a mixed-use guarter with new models for urban living and working



North Cowcaddens can become a fresh, thriving mixed-use quarter characterised by an exciting mix of new models for urban living and working. The City Centre and North Strategic Development Frameworks supports the evolution of Port Dundas into a creative and sustainable mixed-use neighbourhood, where established industrial uses are complemented by existing/new commercial, canal leisure and residential developments.

Between the innovation and knowledge powerhouses of the University and College campuses, enriched by the array of creative and cultural assets and talents in the area, the area can host a new, Productive City District. Here start-ups can testbed ideas and flourish with a ladder of accommodation enabling them to grow. Ideas / entrepreneurs can 'spin out' of the nearby University / College campuses.

The area is currently in flux; characterised by warehousing, edge of city centre / back office functions, car showrooms and storage warehousing. There were already vacant and under-occupied spaces pre-Covid.

However North Cowcaddens presents an opportunity (in tandem with North Townhead) to create an intensive, mixed-use quarter that adapts existing buildings, introduces new development and provides a testbed for new models to deliver mixed-use development. The grid layout of the streets enables Port Dundas Road and Milton Street to provide the basis of a series of local 'High Street' environments accommodating new housing, workshops, creative and digital studios, sharing economy, remanufacturing and makers spaces (Industry 4.0). In addition there exists the possibility to integrate small scale pocket parks / community gardens and leisure / community / cultural spaces enriching the local area.

North Cowcaddens can accommodate a range of housing options and typologies and should be at the vanguard of trying to diversify City Centre housing for families and the elderly (co-living?). Successful regeneration of Calton / Barras suggests lessons to learn to deliver a mixed-use, productive economy area regeneration.

I can work in new wavs and grow my business



Action plan

IMMEDIATE

- Update baseline analysis of land-use, vacancy and
- Identify gaps in analysis and sources of relevant information on existing capacity and projected landuses / market demand / capacity.
- Review existing policies in terms of delivering mixed use development.

SHORT TERM

- Conclude review of policies and market research.
- Identify barriers and opportunities for delivering mixed use development in North Cowcaddens.
- Adjust policies / design guidance accordingly.
- Promote North Cowcaddens area to enable mixed use development / investment.



MEDIUM TERM

- Continue to promote / enable mixed use development.
- Monitor implementation and review policy / procedures.



(+5) LONG TERM

Continue to promote / enable mixed use

Key stakeholders

Glasgow City Council, landowners, HE/FE, Scottish Enterprise, Scottish Futures Trust, developers / investors, Invest Glasgow

Impact/ reach/ term

High Impact / City Centre Project / Long Term

Justifications / observations

The area is underperforming and not making a strong contribution to the city economy or community. North Cowcaddens suffers because of a lack of mixed uses. The adjacent areas north of the M8 are undergoing massive regeneration / redevelopment. North Cowcaddens / Townhead become the next obvious priority to repurpose in line with the future demands of the City Centre.

Baseline analysis, and the City Centre Living Strategy, confirm that the city centre is under-populated. This area can make a significant contribution to increasing the population of the City Centre.

Modern Wharf (OMA), London





Wick Lane (DRMM), London





Hackney Bridge (Turner. Works), London









CC3.6 Major Venue / Destination

Accelerating the regeneration by offering space to large-scale culture, sport or leisure



Locating Glasgow's next major venue / destination would have a large and positive impact in repositioning this part of the City, and, in turn, help to drive regeneration.

Recent investment has been focused on the River / West End (SEC / Hydro) and East End (Emirates Arena) with huge impact for both areas, and the City. It may be that co-locating any future new facility in either of these locations is deemed advantageous. However, having lost the ABC concert venue, and to complement the existing City Centre Theatre District (King's, Theatre Royal, Royal Concert Hall, Pavilion) it could be that a larger, modern venue (for culture, sport, leisure) could help redefine the City Centre offer.

Locating such a facility in Cowcaddens (perhaps north of Cowcaddens Road) would be well served by national / regional public transport (Queen Street Station, Buchanan Bus Station, Cowcaddens Subway) and the national motorway network (M8). It would provide an anchor / destination to enhance footfall and support a diversification of business / leisure offer in the area (and City Centre).

During the DRF consultation process the proposal for a Sports Arena (which could also host concerts / events) has been promoted. This type of destination (providing something not currently available in the City) could provide a new draw to the area and complement existing facilities.



Action plan

IMMEDIATE

• Flag up the possibility of attracting / establishing a future venue / destination in the north of the City / City Centre.

SHORT TERM

- Liaise with potential promotors / operators / interested parties to establish market / audience demand. Market / audience test.
- Develop business case and feasibility study accordingly.



(2/4) MEDIUM TERM

- Conclude feasibility study / identify potential sites.
- Progress project if viable.
- Plan, procure and construct.



(+5) LONG TERM

 Monitor impacts and include events programme within wider Cowcaddens / City Centre offer.

Key stakeholders

Glasgow City Council, interested parties (tbc).

Impact/ reach/ term

High Impact / City Project / Long Term

Justifications / observations

Potential partners expressed interest in the course of the DRF process. If there is any prospect of adding to Glasgow's array of indoor venues (especially if providing a new offer not related to the established locations) then testing site compatibility with candidate locations in Cowcaddens should be undertaken. Attracting a new major destination to the north of the City would have a potentially significant benefit to the area.















CC3.7 City Centre Living @ Cowcaddens

Filling in the gaps with a diversity of housing typologies for a lively neighbourhood



To create a vibrant and convivial City Centre a significant increase in resident population is required.

Cowcaddens DRF area has pockets of residential density; Dundasvale, the northern fringe of Garnethill, student housing east of Dobbies Loan and Woodside, north of the motorway. The quality of life for existing residents needs to be improved. In addition there is scope to bring new residents in to the area by adapting sites to accommodate residential / mixed-use developments (See North Cowcaddens Project Card). In doing so there is an opportunity to diversify housing typologies to accommodate households under-represented in the City Centre (e.g. families and elderly). Additional, new residents can also support enhanced local services and amenities (e.g. education / schools, health and social care) helping ensure Cowcaddens can meet (and surpass) the 20 min Neighbourhood model.

Cowcaddens can make a major contribution to attracting and retaining residents to the area. This would positively impact the regeneration of the District and bolster future change.

My family and friends have great housing options nearby



0 IMMEDIATE

- Review and confirm the Baseline Analysis undertaken in the Cowcaddens DRF.
- Assess the Strategic Housing Investment Plan (SHIP) with respect to Cowcaddens DRF.

(1) SHORT TERM

- Identify blockages in securing more city centre housing (policy, investment etc.).
- Investigate market demand / interest in city centre living.
- Explore scope for RSLs / others to deliver new housing typologies in city centre.
- Identify and promote pilot sites.
- Revise the SHIP accordingly.

(2/4) MEDIUM TERM

- Continue to address / remove barriers to city centre living / mixed use development.
- Continue to promote / market sites / vacant buildings for housing. Monitor impacts.
- Continue dialogue with all parties involved in policy and delivery.

(+5) LONG TERM

Ongoing implementation and monitoring

Key stakeholders

Glasgow City Council, Scottish Futures Trust, Scottish Government, GHA, housing associations, housebuilders / developers, investors, Homelessness Charities, voluntary sector

Impact/ reach/ term

High Impact / Regional Project / Short to Long Term

Justifications / observations

Early analysis and comparison with other equivalent European cities confirms that Glasgow has a low city centre residential density. Analysis indicates that increased population density would greatly assist in improving the city centre.

Most consultees (general public and expert stakeholders) welcomed an increase in resident population, though some consultees raised concerns about barriers to making city centre living work / fit with other uses.















CC3.8 20 Min Cowcaddens

Creating a dynamic mixed-use neighbourhood with amenities within walking distance



To support a vibrant, mixed urban District with distinctive neighbourhoods and a growing population, the provision of appropriate amenities (including community infrastructure, education, health and social care, recreation / leisure space) is vital. This approach to a walkable, compact District is now commonly referred to as a 20 min Neighbourhood.

Whilst Cowcaddens has many attributes well aligned with the 20 min Neighbourhood concept there are certain amenities and facilities that are evidently lacking. Despite it's City Centre location there are several vital venues seemingly under-provided including the lack of a Community Hub / Centre / Venue, quality open space (see (Y)our Great Spaces and Streets Chapter) or a 'High Street'. The possibility of local HE/FE institutions assisting in providing space for local community activity should be explored as a potential 'quick win'. The reprovision of local schools (especially if there is a desire to attract families to live in the City Centre) is also a potential

everyday needs within a short, oleasant walk



Action plan

(0)IMMEDIATE

- Confirm initial 20 Min Neighbourhood mapping of existing and planned amenities.
- Assess any spare capacity, catchment and the potential / projected increases in resident and working population envisaged for Cowcaddens DRF
- Commence supply / demand projections to scope out potential gaps in provision.
- · Review existing policies / planned public sector investment in and around Glasgow city centre.

(1) SHORT TERM

- Review applicable policies for infrastructure investment, developer contributions and any relevant existing / emerging models to assist in delivering enhanced community infrastructure / amenities.
- Conclude supply / demand projections to scope out existing / potential gaps in provision.
- · Adjust policy / investment plans according to updated projects.

(2/4) MEDIUM TERM

- Adjust policy / investment plans according to updated projects.
- Monitor effectiveness of any early adjustments. Implement new policies / investment plans.



(+5) LONG TERM

Ongoing implementation and monitoring.

Key stakeholders

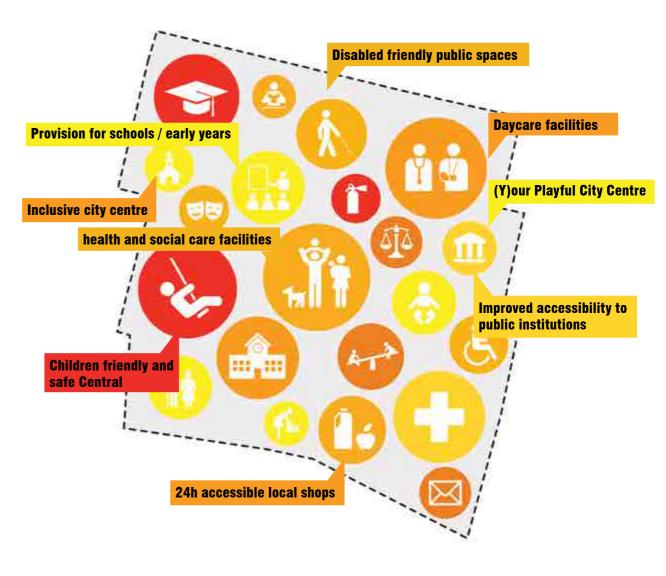
Community Planning Partnership - lead, Glasgow City Council, Community Councils, Scottish Futures Trust, HubCo, NHS, Emergency Services, Public Sector bodies with estate in central Glasgow.

Impact/ reach/ term

High Impact / City Project / Short to Long Term

Justifications / observations

In anticipation of an increased city centre population (resident, working and visitor) it is vital to assess and plan to address any identified shortfall in provision of community infrastructure. Any discussions and analysis regarding increased city centre living also highlights the need to provide the facilities required of an increased population density in central Glasgow.



















CC3.9 Chinatown

Celebrate this historic part of the district as a distinct city centre destination



Glasgow's Chinatown is synonymous with Cowcaddens. As Cowcaddens enters a new phase of regeneration, led by local communities and culture, it is important that Chinatown plays a strong role in the future of the area.

As the Chinese population and demographic has changed in Glasgow (with a significant increase in Chinese students in Partick) the geography of Chinese community, culture and food in the city has changed. The Cowcaddens Chinatown focuses on the Hong Kong community.

Post-Covid there is an opportunity to redefine the role and format of Chinatown. Located on New City Road the implementation of the Underline promises to transform the area. Other initiatives outlined in this DRF further emphasise the significance of this location. Announcing arrival in to Chinatown, with local area branding / public realm enhancements, alongside an improvement plan to enhance the quality and accessibility of the Chinatown offer is important. Introducing cultural and educational dimension would elevate the offer and Chinatown itself could help to provide community facilities / venues for the wider, local population (see (Y)our 20 min Cowcaddens).



Action plan

(0) IMMEDIATE

 Continue to maintain dialogue with Chinatown and the wider Chinese community about their plans.

(1) SHORT TERM

- Develop a costed Chinatown Action Plan (including) economic, community and cultural development).
- Identify potential sources of support / funding. Refresh / relaunch Chinatown with series of events.



MEDIUM TERM

 Continue to seek investment / funding to improve Chinatown environment and develop / deliver an events / cultural programme.



(+5) LONG TERM



98

Ongoing monitoring.

Key stakeholders

Chinatown, with Glasgow City Council and other

Impact/ reach/ term

Medium Impact / Local Project (with International Dimension) / Short to Long Term

Justifications / observations

In an era of heightened appreciation of food culture, and increased awareness of multi-cultural diversity and the contribution BAME communities play in our cities, Chinatown should be at the vanguard of cultural regeneration of Cowcaddens. Moreover it reinforces Glasgow's international outlook and diversity, and creates local distinctiveness.

Consultation with local communities noted Cowcaddens suffered from a lack of identity. An emphasis on the cultural nuances of the District with a better defined Chinatown at its core will help to engender this sense of identity and uniqueness.

Those associated with Chinatown want to see it thrive, as do many of the local community consulted for this DRF.











Transforming (Y)our Cowcaddens

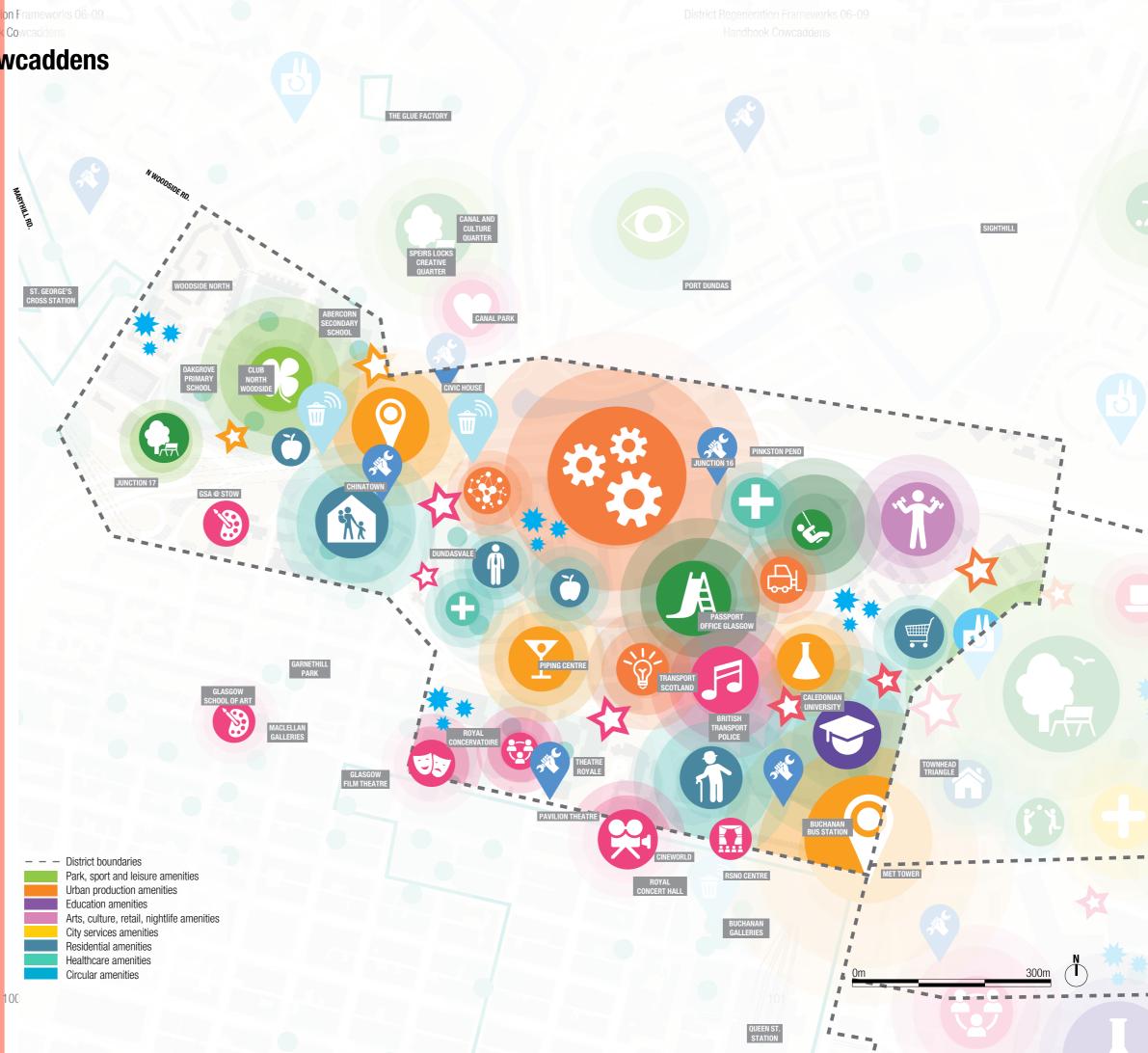
How to organise transformation

CC4.1 District Delivery Taskforce CC4.2 Community Council CC4.3 Living Lab CC4.4 Circular Cowcaddens CC4.5 Cowcaddens Events

There is lots to do, so prioritising who does what, when, and working with whom, becomes fundamental to future success. As outlined in the NE Districts Combined Regeneration Handbook the need to support local communities (resident, business, civic, cultural) is crucial. Moreover the NE Districts is blessed with some major institutions with the clout to help make things happen – especially when working together.

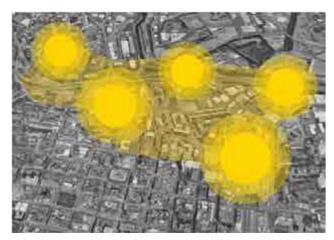
Futhermore there is a way in which, post Covid, these Districts can promote new and emerging ways of adapting the cityscape; to retrofit and modify underoccupied spaces to host Circular Economic activities or to enliven the streets and spaces with temporary events and activities to create positive new memories and invite folk to re-engage with central Glasgow.

In this section we start to elaborate on how best to promote the right coalitions to develop, so we can have a positive ecosystem of community, public, private and voluntary sector organisations working together to deliver a clear Vision, outlined here, to transform Cowcaddens incrementally over the next 10 years.



CC4.1 District Delivery Taskforce

Ensuring a continued voice for local interests with a Community Steering Group



Dedicated Place Leadership and staff resource to drive NE City Centre Districts regeneration - working with (and within?) the GCC City Centre team, with specific focus on Cowcaddens DRF area.

The ambitions outlined in this DRF require leadership, time and skill to convene, coordinate and deliver. A dedicated team to provide Place Leadership, drawing together experience across design, planning, procurement, development, legals, construction and delivery with awareness of public, private and third sectors, will increase the likelihood of success. The governance of this arrangement requires further consideration - it could explore new ways to progress a JV between public bodies / agencies, community and private sectors.

However the DRF is progressed, to ensure public / community oversight, a Community Steering Group should be established comprising members of the local business, resident, civic and cultural community alongside elected members and GCC officers to ensure delivery, local accountability and provide a continued voice and influence for local interests in progressing the DRF Action Plan.

Action plan

(0)IMMEDIATE

- Develop business case to secure funding for dedicated officer(s) to take forward DRF Action Plan.
- Could involve the formation of an ALEO / JV dedicated specifically to Cowcaddens DRF
- Agree governance structures, including Community Steering Group.

SHORT TERM

- Appoint dedicated officer(s) to lead / coordinate
- regeneration in Cowcaddens DRF. Establish KPIs and monitor impacts.

MEDIUM TERM

- Monitor impacts.
- Extend remit as appropriate.

LONG TERM

- Monitor impacts.
- Extend remit as appropriate.

Key stakeholders

Glasgow City Council and project partners

Impact/ reach/ term

High Impact / Quick Win

Justifications / observations

Evidence from elsewhere, combined with observations of available resource, indicate that additional staff / expertise is required to support the City Centre Strategy team and project partners to coordinate delivery of the ambitions of the DRFs. Regenerating Cowcaddens will require a higher level of public sector intervention to deliver sustained change. Community oversight / leadership will also increase the likelihood of successful outcomes.

4.2 Community Council - Dundasvale

Filling in a gap of local representation to benefit from local perspectives



Form a Community Council for Dundasvale

Scope to focus on tenants / residents of Dundasvale housing, but equally important to include as diverse and representative a group as possible. Early indications, based on opinions canvassed during the DRF community engagement process and expressions of interest received (and support / encouragement from local businesses / institutions e.g. Royal Conservatoire) suggest an emerging level of interest which should be capitalised upon. Progressing towards the formation of a Community Council should be prioritised as a potential 'quick win' - giving local folk a voice and filling a gap in local representation that has been missing.



Action plan

(0)IMMEDIATE

- Continue to canvass support from local community to establish Dundasvale community council.
- Obtain advice from GCC community advisers re
- Secure community buy-in and support from others (e.g. RCS).

SHORT TERM

- Convene Community Council
- Network with other established city centre Community
- Review DRF and agree areas of focus / projects to
- Monitor impacts and sustainability of new Community Council. Support / capacity building as necessary.

MEDIUM TERM

- Continue Community Council
- Monitor impacts / effectiveness.

(+5) LONG TERM

- Continue Community Council.
- Monitor impacts / effectiveness.

Key stakeholders

New Dundasvale Community Council - tbc, Glasgow City Council, Queens Cross Housing Association, Dundasvale CIG, associated community groups

Impact/ reach/ term

High Impact / Local Project / Quick Win

Justifications / observations

From the outset of community engagement it was apparent that there was interest in forming local Community Council. Dundasvale is the only area in the City Centre without a Community Council. There was also a desire to improve community networks between tenants / residents of Dundasvale. The DRF project canvassed opinion / sought support for a Community Council throughout the engagement process, with enough interest to suggest it should be progressed.

CC4.3 Living Lab

Joining forces of HE/FE institutions to address environmental, social and health justice



Cowcaddens is a University District and home to two world leading arts schools; RCS and GSA. Applying the innovation and research emerging from the local HE/FE sector will help pioneer and drive regeneration across Cowcaddens.

The reciprocal benefit to the HE/FE institutions and to Cowcaddens / NE City Centre Districts is potentially greatly significant. Between the needs of the area and the areas of research / faculty focus at GCU, University of Strathclyde and City of Glasgow College are well aligned. In addition the opportunity for the creative economy and culture of Cowcaddens to be supported and benefit from the proximity of GSA ad RCS is self-evident.

GCU (the 'University for the Common Good') alone hosts WiSE Centre for Economic Justice. Research Centre for Health. Centre for Climate Justice, Research Centre for Built Environment Asset Management, the Yunus Centre for Social Business and Health and the SMART Technology Centre - all potentially relevant to progressing sustainable regeneration in Glasgow, facing in to the local and global challenges of our era. GCU have noted the prospect of a 'Centre for Living' on campus and serving the local community. This should be progressed to meet the evident need of Cowcaddens communities.





(0) IMMEDIATE

 Convene early discussions with all HE/FE institutions to map out opportunities to apply research and benefit from 'spin out' opportunities for a Living Lab approach to testbed / address issues incl. environmental, social and health justice.

SHORT TERM

- Agree a Place-Based approach for the NE Districts, and Cowcaddens specifically.
- Agree an Action Plan and align early effort with existing research centres / funding streams / local

(2/4) MEDIUM TERM

 Progress with the implementation of a Living Lab concept - perhaps with a dedicated physical presence as deemed appropriate.

LONG TERM

Ongoing implementation / monitoring.

Key stakeholders

GCU, RCS, GSA, CoGC, UoS, Scottish Enterprise, SFT, Glasgow City Council

Impact/ reach/ term

High Impact / National Project / Short to Long Term

Justifications / observations

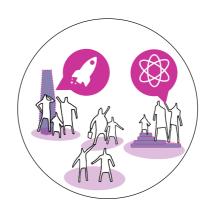
All HE/FE institutions are looking to have social impact and add value to their local communities. The expertise and research based on campus in and near Cowcaddens is formidable and directly relevant.

Enabling knowledge exchange and applied research to benefit local communities and develop place-based, pioneering and practical interventions to promote environmental, social, economic and health equality is a noble goal with potentially massive positive impact for Glasgow.



(Y)our thinkers and inventors collaborations

*link to subgoal "(Y)our collective amenities



The institutions' outdoors hubs: Uses and activities are spilled over to outside spaces (exhibitions, lounges, tribunes, amphitheatres and all types of urban activators) to enable sharing of ideas and knowledge



(Y)our connected knowledge districts



Collaboration between local institutions to share knowledge and expertise in existing education facilities (Learning Quarter and other). Strategically designated areas of connected knowledge, amenities and dynamic districts

(Y)our innovative alliances

*link to subgoal "(Y)our production"

Enhancing temporary and dynamic uses





Policy for alliances between (inter) national scale existing knowledge and cultural institutions (art, music, theatre..) Explore possible scenarios for new programmatic poles linked to innovationeducation-sharing knowledge.





District Regeneration Frameworks 06-09 Handbook Cowcaddens

CC4.4 Circular Cowcaddens

Adopting new initiatives to shift from a linear to a circular economy



Glasgow aspires to be at the vanguard in adopting a Circular Economic model. Cowcaddens has the potential to benefit from helping to pioneer new initiatives to drive the switch from the linear to a circular economy, and space and local need. These uses could be accommodated by adapting under-occupied light industrial spaces within Cowcaddens.

GCC's Circular Economy Route Map outlines a series of actions, with several that could be accommodated in Cowcaddens, for the benefit of local communities and the City Centre generally. These include the following actions (numbering references from the Route Map)

- 4 : Construction Materials (storage options, near site recycling / salvage / exchange, modular construction) creating a base to enable salvage, recycling, storage and modular construction of materials required to retrofit and regenerate the City Centre.
- 6 : Re-manufacturing Sector (innovation, skills) tying in with local skills / jobs and perhaps in alliance with the College to establish a centre of excellence for re-manufacturing.
- 7/8 : Repair Sector + Reuse / Sharing Sector similarly enabling a community-led (business / resident) hub to promote and enable the sharing economy, repair and re-use.





Action plan

(0) IMMEDIATE

 Review the Circular Economy Route Map and other associated documents and identify / ratify local need and opportunity in Cowcaddens.

(1) SHORT TERM

- Assess potential sites and operators to progress these or other initiatives and develop local / national partners and funders
- Develop business case, Circular Cowcaddens action plan, secure space to progress and deliver quick

(2/4) MEDIUM TERM

- Deliver on priority actions from the Circular Cowcaddens Action Plan.
- Monitor impacts and agree / progress next steps



LONG TERM

Ongoing implementation / monitoring.

Key stakeholders

Circular Glasgow, Sustainable Glasgow, Glasgow City Council, Chamber of Commerce, Scottish Enterprise

Impact/ reach/ term

High Impact / Local Project / Short to Medium Term

Justifications / observations

Consultees have recognised the potential for NE City Centre Districts to make a significant contribution in the fair transition to a net zero, circular economy. Cowcaddens has the space (under-occupied sites / buildings incl. warehousing) to be an ideal testbed for some of the actions emerging from the City's Circular Economy Route Map.





(Y)our responsible citizens





of organic waste at

(Y)our library of things



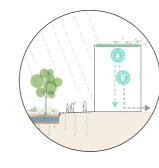
粉曲 Promote upcycling,

sharing and renting things: Resource centres, library of things, second hand shops for sharing resources within the neighbourhood.





(Y)our clean tap water



Collect and reuse rain water in the building, drinkable tap water for all, seperate clean water and flush

(Y)our circular systems



総 ○ Promote circular systems in the construction field for new or retrofitted buildings and public space construction works. Non-toxic and low carbon emission production

CC4.5 Cowcaddens Events

Reinforce the district's cultural assets and diversity with public events and activities



Post-Covid Cowcaddens needs to celebrate its cultural assets and diversity and showcase some of the opportunity sites and local pioneers in the area. Early action to provide an 'optimism boost' - announcing a fresh and dynamic way forward for Cowcaddens would set the tone.

Glasgow has developed a strong track record in using events to enliven the city centre, trial activities and seek to change perceptions about parts of the city centre. This is especially crucial post-Covid, as we reimagine the city centre. Cowcaddens urgently requires to be reimagined and critically have perceptions changed. Several consultees indicated a willingness to work with GCC to deliver events / activity with the local community, with a focus on enabling existing events and encouraging targeted new activities.

Development of an innovative, creative and continuous programme of events / temporary / permanent interventions to transform vacant and under-utilised sites / streets in Cowcaddens DRF could include; temporary sports / play spaces, temporary gardens (Stalled Spaces), street festivals (food, light, art) and an arts strategy and programme of permanent and temporary installations to meaningfully embed visual and performing arts in to the Cowcaddens District. Explore scope to trial public arts projects in Cowcaddens via planned city arts festivals / events (e.g. Sonica, Glasgow International etc.).

We love going to great events in the area



Action plan

(0) IMMEDIATE

- Map out current initiatives (e.g. Stalled Spaces etc.).
- Obtain feedback from property owners / groups interested in progressing ideas. Engage with GSA and RCS Community Outreach.
- Commence mapping of candidate sites (vacant / under occupied sites and street spaces).
- Review funding / 'red tape' issues.
- Review effectiveness of existing events programming.

SHORT TERM

- Continue and conclude review of current events programming.
- Progress and deliver events / ideas in planning or emerging through DRF.
- Commission and finalise (Y)our Cowcaddens Public Arts Strategy and Events Programme.
- Make funding applications to implement (including S75
- Adjust / refine / streamline approvals processes / contact points at GCC for advice to enable more community-led activity.
- Develop prioritised programme and fund dedicated officer(s) to coordinate and enable street events.

MEDIUM TERM

 Deliver DRF Arts Strategy and Events Programme monitor and review impacts



(+5) LONG TERM

Key stakeholders

Circular Glasgow, Sustainable Glasgow, Glasgow City Council, Chamber of Commerce, Scottish Enterprise

Impact/ reach/ term

High Impact / Local Project / Short to Medium Term

Justifications / observations

Consultees have recognised the potential for NE City Centre Districts to make a significant contribution in the fair transition to a net zero, circular economy. Cowcaddens has the space (under-occupied sites / buildings incl. warehousing) to be an ideal testbed for some of the actions emerging from the City's Circular Economy Route Map.

















Project code and scale

		•	City / Regional Scale (Strategic)	District Scale	Local Scale
Strategic	:	0.1 Great Streets and Spaces as Strategic connections	+		
projects as	:	0.2 Dissolving M8 Barriers	+		
drivers for		0.3 Opened-up Buchanan Cluster	+		
changes			_		
	:	1.1 Buchanan Bus Station Upgrade	+		
/V\our woll		1.2 Untangled Motorway	+		
(Y)our well connected		1.3 Active Travel Networks	_	+	
Cowcaddens		1.4 (S)low Traffic Cowcaddens Neighbourhoods		Ť	
		1.5 Revised Cowcaddens Car Parking		÷	
	•••			-	
	:	2.1 Cowcaddens Road		+	
	•	2.2 Canal to Cathedral		+	
		2.3 Cowcaddens Cross		+	
Y)our great		2.4 Canal Park		<u></u>	
space and		2.5 Avenue of the Arts PLUS	+		
streets		2.6 Vibrant Woodside Viaduct	-	+	
	÷	2.7 Arts Gardens		-	4
	:	2.8 Canal Connections		+	
		2.9 New Woodside Park		÷	
	:	3.1 Cowcaddens Cultural Cluster			
		3.2 Cultural Campus Connections	<u> </u>	+	
		3.3 Open City Centre Campus - GCU	+	+	
(Y)our	7	3.4 City Centre Operational / Logistics Hub	4	_	
thriving		3.5 North Cowcaddens	_	+	
owcaddens		3.6 Major Venue / Destination	+		
		3.7 City Centre Living @ Cowcaddens	_	+	
	•	3.8 20 Min Cowcaddens		+	
		3.9 Chinatown		+	
	:	4.1 District Delivery Taskforce		+	
(Y)our	į	4.2 Community Council		-	+
\ / ·-		4.3 Living Lab			+
nablers for		4.4 Circular Cowcaddens			4
enablers for change	•			-	_

110

(Y)our City Centre Performance Monitor

There is an urgent need for a (Y)our City Centre Performance Monitor – see Phase 2 DRFs. The Phase 3 DRF Scorecard is based on qualitative / initial assessments and requires more detailed, quantitative assessment. Criteria should be reviewed and updated as local and national policy adjusts. Recent GCC policy confirmed the intention to establish an holistic benchmarking / impact metrics or dashboard to assess policy and project outcomes and refine implementation and new policies accordingly.

Glasgow's Climate Plan – Chapter 4.0 – Monitoring and Evaluation Plan; commits to develop benchmarking dashboard. Circular Economy Route Map – Section 4.1 – Metric and Indicators: identifies need for impact metrics and regional, city and community scales.

The DRF Scorecard

The DRF Project Scorecard Assessments are made against 8 criteria (each with a positive direction or aim) and the extent to which the Project makes a contribution (positive, neutral or negative). Further detailed qualitative and quantitative analysis is required to test and verify these assessments. The 8 criteria seek to align national and local policy ambitions from Scottish Planning Policy, the National Planning Framework 4 (draft – Position Statement), the Place Standard, Glasgow City Council Strategic Plan 2017-2022, and the City Centre Strategic Development Framework. In addition the DRF Project Team have developed criteria in a DRF Sustainability Framework (see Technical Appendices).

The DRF Scorecard criteria most directly take cognisance of the ambitions in the GCC Strategic Plan and the DRF Sustainability Framework, whilst recognising alignment with the aforementioned national and local policies. The DRF Projects are simply assessed against the anticipated contribution against each criteria;

- Negative contribution
- O Neutral
- + Positive contribution
- ++ Very positive contribution
- +++ Exemplar contribution

KPIs

Useful Projects (metrics per DRF Sustainability Framework)

Where definitive %age target does not exist then trend or tendency is stipulated (ref brackets)

- Carbon Neutral by 2030
- Zero waste communities
- Urban Greening Factor 0.4
- 20% Net Biodiversity Gain
- (reducing) % Car free journeys
- (increasing) % Properties with high speed broadband
- Carry out Community Needs Assessment to ensure DRFs meet local needs
- Net improved air quality
- Comfortable Microclimate: indoor environments designed to meet CIBSE TM59 overheating criteria and external spaces to meet minimum BRE 'Sunlight hours'

111

• (increasing) % Total area that achieves a Healthy Streets score of 9-10

Policy Alignment

This Grid seeks to map a selection of national and local policy and strategy to develop a series of Scorecard Criteria against which to assess DRF Project alignment with declare targets, ambitions and objectives. The Scorecard Criteria should be developed and measured against specific KPIs. An initial review of alignment and KPIs is outlined in this Grid.

							Specific KPIS. A	ii iiiidai iotioti (or angilinoni an	a 14 10 10 0atiiii 0	a iii aiio aiiai	
National	Scottish Planning Policy, (6 Qualities of Place)	Distinctive		Welcoming Safe and Pleasant	Easy to Move Around		Adaptable	Resource Efficient				
	Scottish Planning Policy: Principles	A Successful, Sustainable Place			A Connected Place		A Low Carbon Place		A Natural, Resilient Place			
	NDE 4 (droff) Outcomes	A Wellbeing Economy			Net-Zero Emission					Resilient Communities		
	NPF 4 (draft) Outcomes	Better, Greener Places										
	Place Standard		Streets + Spaces	Play + Recreation	Moving Around				Natural Space	Facilities + Amenities	Influence + Sense of Control	
اه		Work and Local Economy		Social Contact	Public Transport			Care + Maintenance		Housing + Communities		
Policy Scale Regional				Feeling Safe	Traffic + Parking					Identity + Belonging	1	
	GCC Strategic Plan	A Thriving Economy A Vibrant City		A Healthier City			A Sustainable + Low Carbon City			Resilient + Empowered Neighbourhoods	A Well Governed City that Listens + Responds	Excellent + Inclusive Education
	City Centre SDF Outcomes		A Vibrant City Centre		A Connected City Centre		A Sustainable City Centre		A Green + Resilient City Centre			
	City Centre SDF Place Ambitions	Reinforce Economic Competitiveness	Repopulate and Improve Liveability		Reduce Traffic Dominance Reconnect with Surrounding Communities and Riverside			Repair, restore and enhance urban fabric	Green the Centre / Make Climate Resilient			
Project	DRF Sustainability Framework (Useful Projects)			Improved Health + Wellbeing	Better Connected Places		Climate Action / Neutral	Reduced Resources	Restoring Nature	Adding Community Value		
	DRF Project Scorecard	A Thriving Economy	A Vibrant City	A Healthier City	Better Connected Places		Climate Neutral	tral Resource Efficient Restoring Nature		More Resilient Communities		
	KPIs (GCC Strategic Plan)	Growing, diverse economy, More in work / training, Business innovation / skills,	Events, heritage, culture, Tourism, sport, activities	Healthier population, Preventative healthcare, Integrated services,	Citizens use active travel, Integrated public transport, less congestion		Low carbon footprint,	Well maintained,			decision making, Tackling inequality	Improved attainment, Young people go on to work, training or HE/FE
Key Performance Indicators	KPIs (Useful Projects)			Net improved air quality, % total area that achieves Healthy Streets score of 9 or 10, Comfortable Microclimate: indoor environments designed to meet CIBSE TM59 overheating criteria and external spaces to meet minimum BRE 'Sunlight hours'	% Car free journeys % Properties with high speed broadband		Carbon Neutral by 2030 Zero Emissions by 2045	Zero Waste Communities	20% Net Biodiversity Gain	Deliver net positive, local needs based, social value		
	KPIs (SDF)		Repopulate the City Centre – Double the Population, More mixed uses, More attractions, more diverse retail, better public realm		Integrated 'green grid, Priority for active travel, Connect to the city region, Reduce car journeys in the City Centre by 30% by 2030 and 50% by 2050, Repurposing road space from cars to other modes.		20 min neighbourhoods, Distinctive / historic townscape, Repair the townscape, Density		High quality open space, Connected green- blue infra, 'green the grey' More climate resilient, Net zero carbon place	13		

Project Scorecards - (Y)our Cowcaddens

	A Thriving Economy	A Vibrant City	A Healthier City	Better Connected Places	Climate Neutral	Resource Efficient	Restoring Nature	More Resilient Communities	Notes / Comments
(Y)our Well Connected Cowcaddens									
CC1.1 Buchanan Bus Station upgrade	++	++	++	+++	++	+	0	++	Significant off-site benefits for adjacent areas – reducing severance.
CC1.2 Untangled Motorway Spaghetti	+	++	+++	+++	++	++	++	++	
CC1.3 Active Travel Networks	++	++	++	+++	+++	+	++	++	
CC1.4 (S)low Traffic Cowcaddens Neighbourhoods	+	++	+++	+++	++	++	++	++	
CC1.5 Revised Cowcaddens Car Parking	+	++	++	+	++	++	+	+	Scope for parlkets / nature-based solutions
(Y)our Great streets & Spaces									
CC2.1 Cowcaddens Road	++	++	++	++	++	++	+	++	Mixed-use economic development
CC2.2 Canal to Cathedral	+	++	++	+++	++	+	++	++	Reducing M8 severance
CC2.3 Cowcaddens Cross	++	++	++	++	++	+	+	++	Potential to introduce more nature-based solutions / biodiversity.
CC2.4 Canal Park	++	++	+++	++	++	++	+++	+++	·
CC2.5 Avenue of the Arts PLUS	++	+	++	+++	+++	++	++	0	Incorporating digital / sustainable infrastructure t create exemplar
CC2.6 Vibrant Woodside Viaduct	++	+++	++	+++	++	++	+	+++	Scope for unique urban / community amenity. Reducing M8 severance
CC2.7 Arts Gardens	+	++	++	+	++	+	++	++	Community and culture-led action / benefits
CC2.8 Canal Connections	+	++	++	++	++	+	+++	++	Emphasis on blue-green infrastructure
CC2.9 New Woodside Park	+	++	+++	++	++	+	+++	+++	
(Y)our Thriving Cowcaddens									
CC3.1 Cowcaddens Cultural Cluster	+++	+++	++	++	+	+	+	++	
CC3.2 Cultural Campus Connections	++	+++	++	++	+	+	+	+	
CC3.3 Open City Centre Campus – GCU	++	++	++	+++	++	+	++	++	
CC3.4 City Centre Operational / Logistics Hub	+++	+	+	++	++	+	0	+	
CC3.5 North Cowcaddens	+++	+++	++	++	++	++	+	++	
CC3.6 Major Venue / Destination	+++	+++	++	++	+	+	0	++	
CC3.7 City Centre Living @ Cowcaddens	++	+++	++	++	+++	++	+	+++	
CC3.8 20 Min Cowcaddens	++	+++	++	++	++	+	++	+++	
CC3.9 Chinatown	+++	+++	++	+	+	+	0	++	
Transforming (Y)our Cowcaddens									
CC4.1 District Delivery Taskforce	++	++	++	++	++	++	++	+++	
CC4.2 Community Council	++	+++	+	++	++	+	++	+++	
CC4.3 Living Lab	++	++	++	+	++	+	+	+++	
CC4.4 Circular Cowcaddens	+++	++	++	++	+++	+++	++	+++	
CC4.5 Cowcaddens Events	++	+++	++	+	+	+	+	+++	

on Frameworks 06-09

Cowcaddens

District Regeneration Frameworks 06-09

Handbook Cowcaddens

Future Cowcaddens' Vision

Strategic projects as drivers for change

(refer to Strategy Document)

0.1 Great Streets and Spaces as Strategic connections

0.2 Dissolving M8 Barriers

0.3 Opened-up Buchanan Cluster

1 (Y)our Well Connected Cowcaddens Enhanced infrastructure and mobility

- 1.1 Buchanan Bus Station Upgrade
- 1.2 Untangled Motorway Spaghetti
- 1.3 Active Travel Networks
- 1.4 (S)low Traffic Cowcaddens Neighbourhoods
- 1.5 Revised Cowcaddens Car Parking

2 (Y)our Great Spaces + Streets Network of public and natural spaces

- 2.1 Cowcaddens Road
- 2.2 Canal to Cathedral
- 2.3 Cowcaddens Cross
- 2.4 Canal Park
- 2.5 Avenue of the Arts PLUS
- 2.6 Vibrant Woodside Viaduct
- 2.7 Arts Gardens
- 2.8 Canal Connections
- 2.9 New Woodside Park

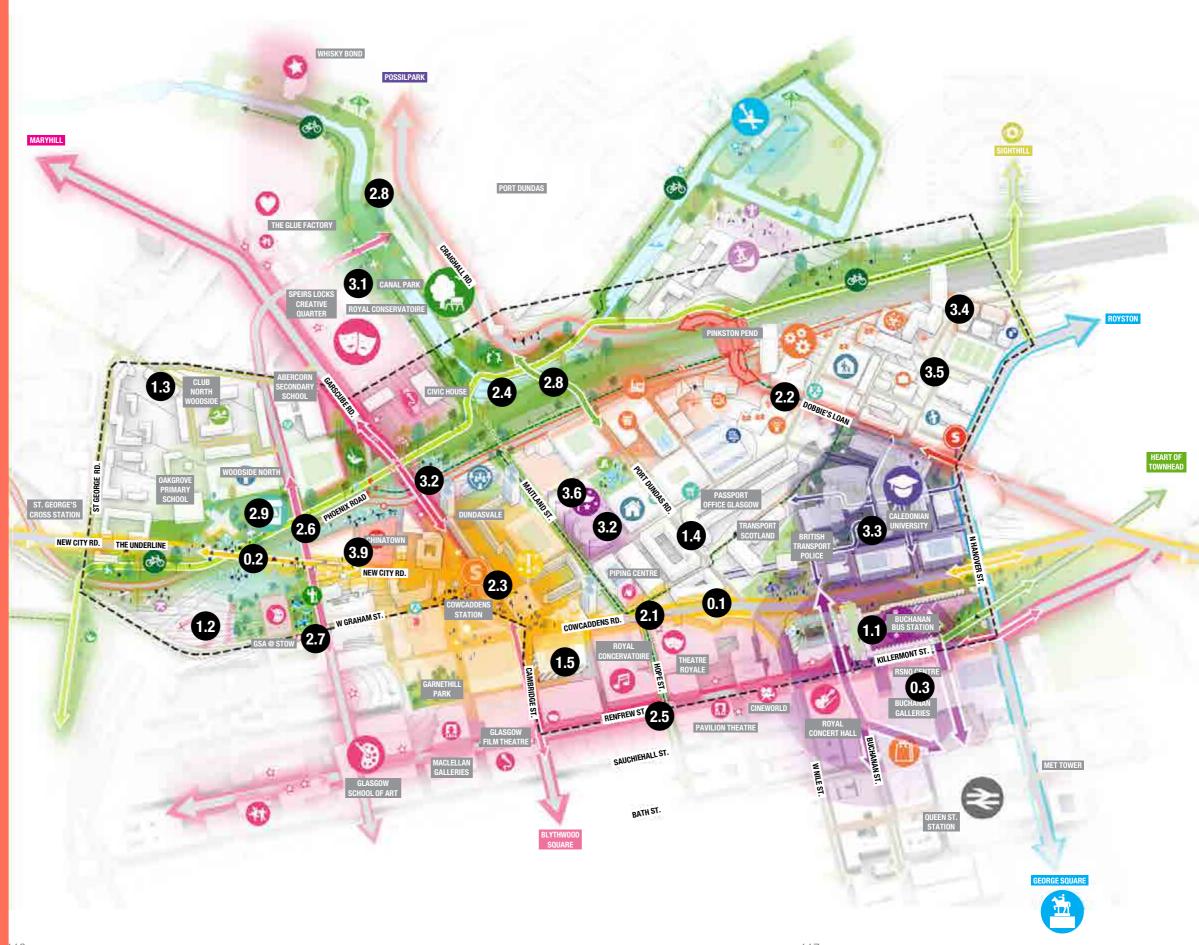
3 (Y)our Thriving Cowcaddens Intensified programme

- 3.1 Cowcaddens Cultural Cluster
- 3.2 Cultural Campus Connections
- 3.3 Open City Centre Campus GCU
- 3.4 City Centre Operational / Logistics Hub
- 3.5 North Cowcaddens
- 3.6 Major Venue / Destination
- 3.7 City Centre Living @ Cowcaddens
- 3.8 20 Min Cowcaddens
- 3.9 Chinatown

4 Transforming (Y)our Cowcaddens Structure of public amenities

- 4.1 District Delivery Taskforce
- 4.2 Community Council
- 4.3 Living Lab
- 4.4 Circular Cowcaddens
- 4.5 Cowcaddens Events

CC1.3, CC1.4, CC3.7, CC3.8 and all CC4 series projects are District-wide and therefore not annotated on Framework Plan



(Y)our Next Steps

How to get started? What are the priorities? Where to focus early efforts?

The ambitions and extent of the Projects outlined in the Framework, in Chapter 2 and Action plan, in Chapter 3, can be daunting. So it is important to identify some early actions and tasks that can make a start, however modest, and start to build momentum and make progress towards the longer term vision.

Many of the priorities are well known and were suggested by local people during the engagement conversations and co-design workshops. So, let's start to work together, and actively start to make Cowcaddens even better, starting now!

Quick wins

Projects that benefit the community in the short term

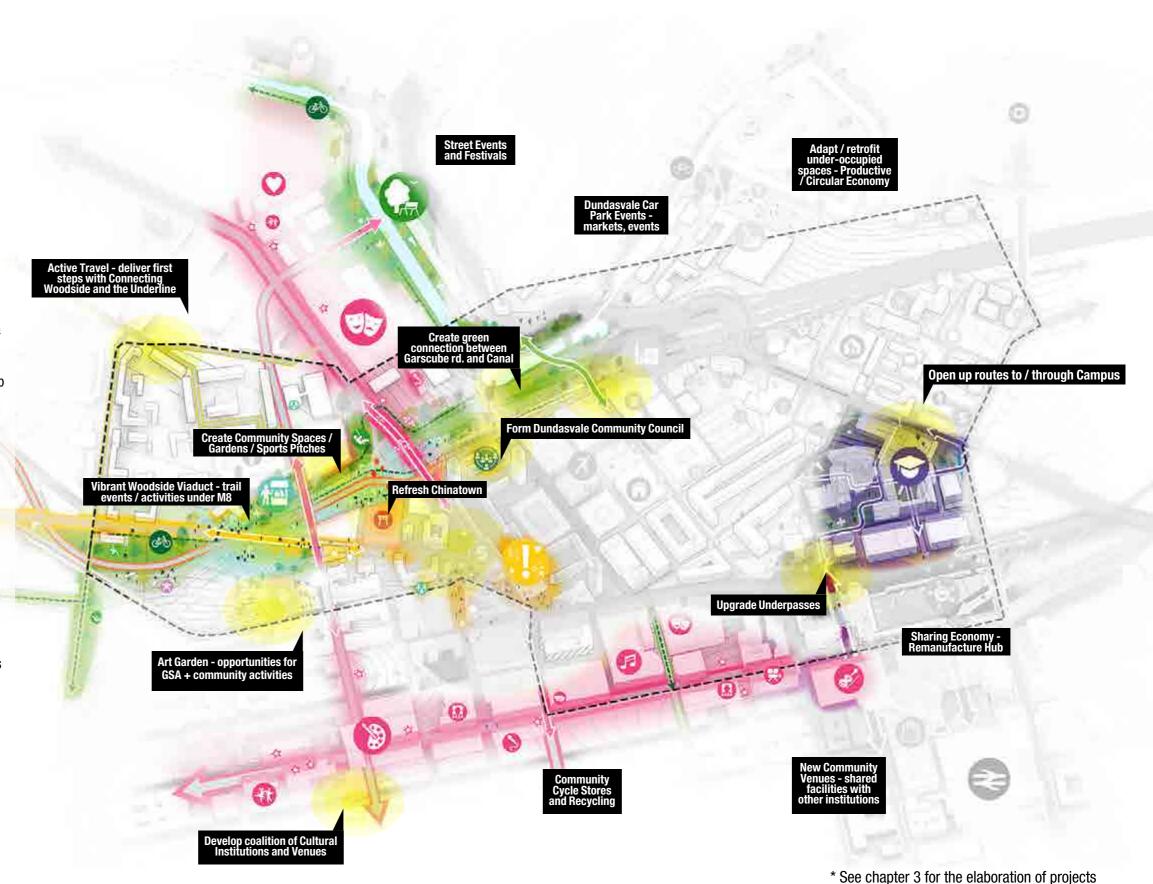
Next Steps

This Chapter should be read in conjunction with the Next Steps Chapter in the accompanying NE District Combined Regeneration Handbook.

Getting the Local Basics Right

In response to feedback from the local community and issues observed during fieldwork the following points are highlighted;

- Keep all public space clean and well maintained
- Ensure disabled / accessibility to all parts of the NE Districts – retaining on-street parking, removing barriers to access (e.g. poorly maintained paths, ponding etc.)
- Ensure walking, wheeling and cycle paths are barrierfree, well maintained, properly lit and continuous with places to stop and rest
- Remove unnecessary clutter in public space to achieve a tidier, obstruction-free and more welcoming appearance
- Confirm maintenance responsibilities with partners and publish these so communities can engage in stewardship of their local areas
- Enhance maintenance and planting of all green spaces
- Empower community groups to take on community open spaces where there is surplus space and declared interest (e.g. community growing spaces)
- Audit proximity to facilities, amenities and services with respect to achieving 20 minute neighbourhood accessibility and a walkable District,
- Agree resident parking regime (a baseline perhaps permit based) and strictly enforce new regime
- Provide convenient community / resident recycling and resident bike stores across the NE City Centre Districts
- Prioritise new bus routing / enhanced services through the District serving key public destinations (healthcare, education, culture) and rail / subway interchanges
- · Prioritise finding new uses for 'buildings at risk' registers
- Apply a 'can do' / presumptive yes approach to adapting existing under-occupied buildings and spaces to ensure we can retrofit the District
- Future-proof the District by upgrading thermal performance of existing buildings (prioritising housing stock), decarbonising energy sources and integrating sustainable infrastructure in to future urban / public realm projects (e.g. surface water management, district heating and superfast broadband).





Client:

Glasgow City Council

Team:

Austin-Smith: Lord Lead Co

Studio for New Realities

Urban Movement

Lead Consultant, Local Urban Design, Project Management, Community + Stakeholder Engagement

Urban Design Lead; Programmatic Strategy Lead, Urbanism

Urban Mobility, Transport Strategy, Active Travel Strategy

WAVEparticle Creative Community Engagement; Urban Arts / Culture Advisors

Stantec (PBA) Economics Consultants

Ryden Property Market Advice
Useful Projects Urban Sustainability

Space Syntax Urban Mobility Advisors; Spatial Data Analysis

Civic Engineers Sustainable Engineering

Austin-Smith:Lord:

Graham Ross; Fraser Docherty; Michael Baldwin; Rowan Carmichael

Studio for New Realities

Jeroen Zuidgeest; Francesca Rizzetto; Marie Saladin; Rozemarijn Stam; Daniele Ceragno; Paloma Garcia; Baseline report: Ryanne Janssen; Michele Maritano; Maria Salmatzidou; Juliana Giraldo

Urban Movement:

Christopher Martin; Becca Jones; Amy Priestley

Austin-Smith: Lord



www.newrealities.eu studio@newrealities.eu +31 (0)10 333 0466



www.urbanmovement.co.uk hello@urbanmovement.co.uk +44 (0)20 3567 0710

www.austinsmithlord.com glasgow@austinsmithlord.com +44 (0)141 223 8500